

## FLORIDA DEPARTMENT OF Environmental Protection

Southeast District Office 3301 Gun Club Road, MSC 7210-1 West Palm Beach, FL 33406 561-681-6600 Ron DeSantis Governor

Jeanette Nuñez Lt. Governor

**Shawn Hamilton** Secretary

#### **Permittee/Authorized Entity:**

Indian River County c/o Rich Szpyrka 1801 27th Street Vero Beach, FL 32960 rszpyrka@ircgov.com

#### **Indian River County Shooting Range**

#### **Authorized Agent:**

G.K. Environmental, Inc. c/o George Kulczycki 155 McKee Lane Vero Beach, FL 32960 gke@me.com

#### **State 404 Program Individual Permit**

Indian River County
Permit No.: 31-0420933-001-SFI

Permit Issuance Date: August 8, 2023

Permit Expiration Date: August 8, 2028

#### **State 404 Program Individual Permit**

Permittee: Indian River County Permit No: 31-0420933-001-SFI

#### PROJECT LOCATION

The activities authorized by this permit are located at 10455 102<sup>nd</sup> Terr., Sebastian, FL 32958, part of the Fleming Land Grant, Section 20 Township 31S and Range 38E in Indian River County, at Latitude N27° 46′ 57.00″, Longitude W-80° 32′ 46.00″.

#### PROJECT DESCRIPTION

The permittee is authorized to fill 0.78 acres of wetlands for improvements to the existing sporting clays course cart trails (i.e., golf cart path), which will be constructed with porous rock to allow for both vertical and horizontal hydrologic percolation.

To offset unavoidable impacts to wetlands that will occur from these authorized activities, the permittee shall purchase 0.50 palustrine emergent wetland credits from Basin 22 Mitigation Bank.

Authorized activities are depicted on the attached exhibits.

#### **AUTHORIZATIONS**

#### State 404 Program Individual Permit

The Department has determined that the activity qualifies for a State 404 Program Individual Permit. Therefore, the State 404 Program Permit is hereby granted, pursuant to Part IV of Chapter 373, Florida Statutes (F.S.), and Chapter 62-331, Florida Administrative Code (F.A.C.).

#### Other Authorizations

You are advised that authorizations or permits for this activity may be required by other federal, state, regional, or local entities including but not limited to local governments or municipalities. This permit does not relieve you from the requirements to obtain all other required permits or authorizations.

The activity described may be conducted only in accordance with the terms, conditions and attachments contained in this document. Issuance and granting of the permit and authorizations herein do not infer, nor guarantee, nor imply that future permits, authorizations, or modifications will be granted by the Department.

#### PERMIT CONDITIONS

The activities described must be conducted in accordance with:

- The Specific Conditions
- The General Conditions
- The limits, conditions and locations of work shown in the attached drawings
- The term limits of this authorization

You are advised to read and understand these conditions and drawings prior to beginning the authorized activities, and to ensure the work is conducted in conformance with all the terms, conditions, and drawings herein. If you are using a contractor, the contractor also should read and understand these

Permit No: 31-0420933-001-SFI

conditions and drawings prior to beginning any activity. Failure to comply with these conditions, including any mitigation requirements, shall be grounds for the Department to revoke the permit and authorization and to take appropriate enforcement action. Operation of the facility is not authorized except when determined to be in conformance with all applicable rules and this permit and sovereignty submerged lands authorization, as described.

#### **SPECIFIC CONDITIONS**

(1) All activities shall be implemented following the plans, specifications and performance criteria approved by this permit. This permit shall expire on August 8, 2028 pursuant to 62-331.090(2), F.A.C. Any deviations must be authorized in a permit modification in accordance with rule 62-331.080, F.A.C. Any deviations that are not so authorized may subject the permittee to enforcement action and revocation of the permit under chapter 373, F.S.

#### SPECIFIC CONDITIONS - PRIOR TO ANY CONSTRUCTION

- (2) After selection of the contractor to perform the authorized activities and prior to the initiation of any work authorized by this permit, the permittee (or authorized agent) and the contractor shall attend a pre-construction conference with a representative of the Department. It shall be the responsibility of the permittee to contact the Department's Compliance Assistance Program, by email <a href="mailto:SED\_Compliance@FloridaDEP.gov">SED\_Compliance@FloridaDEP.gov</a>, or by phone (561) 681-6600, to schedule the pre-construction conference.
- (3) Staked erosion control devices shall be placed around the project area and any staging areas. All surface waters outside the specific limits of construction authorized by this permit shall be protected from erosion, siltation, sedimentation, and/or scouring. Staked erosion control devices shall be maintained and shall remain in place for the duration of project construction to ensure that turbid discharges into wetlands or surface waters do not occur. The permittee shall be responsible for ensuring that turbidity control devices are inspected daily and maintained in good working order during all phases of construction authorized by this permit until all areas that were disturbed during construction are sufficiently stabilized to prevent turbid discharges.
- (4) Prior to initiation of any work authorized by this permit, all wetlands, surface waters, and storm drains outside the specific limits of construction authorized by this permit shall be protected from erosion, siltation, sedimentation, and/or scouring, including the placement of staked erosion control devices around the project area and staging area(s) that are located outside of any authorized impact areas.
- (5) Prior to construction, the limits of impact shall be clearly marked in a way which is visible and obvious to anyone performing work on-site, including someone operating heavy equipment. Orange construction fence or tall flagged stakes along the construction limits are possible methods.

#### SPECIFIC CONDITIONS – CONSTRUCTION ACTIVITIES

- (6) This permit authorizes permanent impacts to the wetland fill area shown in the attached permit drawings. No other areas are authorized to be impacted, which includes but is not limited to clearing with the use of heavy equipment, filling, or excavation.
- (7) Any fill material used shall be clean fill and free of vegetative matter, trash, rebar, garbage, toxic or hazardous waste, or any other unsuitable materials.

Permit No: 31-0420933-001-SFI

All storage or stockpiling of tools or materials (i.e. lumber, pilings, debris, etc.) shall be (8) limited to uplands or within the impact areas authorized by this permit.

- (9) The following measures shall be taken immediately by the permittee when turbidity levels within waters of the State surrounding the project site exceed 29 NTUs above background:
  - a. Immediately cease work contributing to the water quality violation.
- b. Stabilize exposed soils contributing to the violation. Modify the work procedures responsible for the violation, install additional turbidity containment devices and repair non-functioning turbidity containment devices.
  - c. Notify the Department within 24 hours of the time the violation is first detected.
- During construction, the stormwater system shall be inspected periodically for accumulation of debris, trash, and silt. Accumulations of debris, trash, and silt that negatively affect the function of the system shall be removed upon discovery.

#### SPECIFIC CONDITIONS – MITIGATION

Prior to any construction or impacts authorized by this permit, the permittee shall provide the Department with documentation that 0.50 federal freshwater herbaceous mitigation credits have been deducted from the credit ledger of the Basin 22 Mitigation Bank.

#### **SPECIFIC CONDITIONS - LISTED SPECIES**

The Department, in coordination with the US Fish and Wildlife Service and the Florida Fish and Wildlife Conservation Commission, has assessed potential habitat and species information, geospatial data, and other available information for this project site. The Department has not received or discovered any information that the proposed project is reasonably expected to affect federally or statelisted threatened or endangered species or habitat critical to these species.

#### SPECIFIC CONDITIONS – OPERATION AND MAINTENANCE ACTIVITIES

The permittee shall be responsible for the operation and maintenance of the stormwater management system. The stormwater management system shall be routinely inspected to ensure adequate performance. All drainage structures shall be routinely inspected as well, especially during and after a rain event. A maintenance schedule shall be implemented to ensure that the stormwater management system is functioning as designed.

#### SPECIFIC CONDITIONS – MONITORING/REPORTING REQUIREMENTS

The permittee shall be responsible for keeping records documenting that relevant permit conditions are met. This documentation shall include, at a minimum, the date of each inspection, the name and qualifications of the inspector, any maintenance actions taken, and a determination by the inspector as to whether the system is operating as intended. Inspection documentation must be readily available and shall be provided at the Department's request.

#### GENERAL CONDITIONS FOR STATE 404 PROGRAM INDIVIDUAL PERMITS

(1) General Conditions under section 62-331.054, F.A.C.:

Permit No: 31-0420933-001-SFI

(a) The permittee shall comply with all conditions of the permit, even if that requires halting or reducing the permitted activity to maintain compliance. Any permit violation constitutes a violation of Part IV of Chapter 373, F.S., and this Chapter, as well as a violation of the CWA.

- (b) The permittee shall take all reasonable steps to prevent any unauthorized dredging or filling in violation of this permit.
- (c) The permittee shall timely notify the Agency of any expected or known actual noncompliance.
- (d) Upon Agency request, the permittee shall provide information necessary to determine compliance status, or whether cause exists for permit modification, revocation, or termination.
- (e) Inspection and entry. The permittee shall allow the Agency, upon presentation of proper identification, at reasonable times to:
  - 1. Enter upon the permittee's premises where a regulated activity is located or where records must be kept under the conditions of the permit,
  - 2. Have access to and copy any records that must be kept under the conditions of the permit,
  - 3. Inspect operations regulated or required under the permit, and
  - 4. Sample or monitor, for the purposes of assuring permit compliance or as otherwise authorized by the CWA, any substances or parameters at any location.
- (2) Applicable General Conditions under section 62-330.350(1), F.A.C., modified to contain applicable references under Chapter 62-331, F.A.C. (remove those that are not applicable):
  - (a) All activities shall be implemented following the plans, specifications and performance criteria approved by this permit. Any deviations must be authorized in a permit modification in accordance with rule 62-331.080, F.A.C. Any deviations that are not so authorized may subject the permittee to enforcement action and revocation of the permit under chapter 373, F.S.
  - (b) A complete copy of this permit shall be kept at the work site of the permitted activity during the construction phase, and shall be available for review at the work site upon request by the Agency staff. The permittee shall require the contractor to review the complete permit prior to beginning construction.
  - (c) Activities shall be conducted in a manner that does not cause or contribute to violations of state water quality standards. Performance-based erosion and sediment control best management practices shall be installed immediately prior to, and be maintained during and after construction as needed, to prevent adverse impacts to the water resources and adjacent lands. Such practices shall be in accordance with the State of Florida Erosion and Sediment Control Designer and Reviewer Manual (Florida Department of Environmental Protection and Florida Department of Transportation, June 2007), and the Florida Stormwater Erosion and Sedimentation Control Inspector's Manual (Florida Department of Environmental Protection, Nonpoint Source Management Section, Tallahassee,

Permit No: 31-0420933-001-SFI

Florida, July 2008), which are both incorporated by reference in subparagraph 62-330.050(9)(b)5., F.A.C., unless a project-specific erosion and sediment control plan is approved or other water quality control measures are required as part of the permit.

- (d) At least 48 hours prior to beginning the authorized activities, the permittee shall submit to the Agency a fully executed Form 62-330.350(1), "Construction Commencement Notice," (October 1, 2013), (<a href="http://www.flrules.org/Gateway/reference.asp?No=Ref-02505">http://www.flrules.org/Gateway/reference.asp?No=Ref-02505</a>), incorporated by reference herein, indicating the expected start and completion dates. A copy of this form may be obtained from the Agency, as described in subsection 62-330.010(5), F.A.C., and shall be submitted electronically or by mail to the Agency. However, for activities involving more than one acre of construction that also require a NPDES stormwater construction general permit, submittal of the Notice of Intent to Use Generic Permit for Stormwater Discharge from Large and Small Construction Activities, DEP Form 62-621.300(4)(b), shall also serve as notice of commencement of construction under this chapter and, in such a case, submittal of Form 62-330.350(1) is not required.
- (e) Unless the permit is transferred under rule 62-331.100, F.A.C., the permittee is liable to comply with the plans, terms, and conditions of the permit for the life of the project or activity.
- (f) Within 30 days after completing construction of the entire project, or any independent portion of the project, the permittee shall provide the following to the Agency, as applicable:
  - 1. For an individual, private single-family residential dwelling unit, duplex, triplex, or quadruplex "Construction Completion and Inspection Certification for Activities Associated with a Private Single-Family Dwelling Unit" [Form 62-330.310(3)]; or
  - 2. For all other activities "As-Built Certification and Request for Conversion to Operation Phase" [Form 62-330.310(1)].
  - 3. If available, an Agency website that fulfills this certification requirement may be used in lieu of the form.
- (g) If the final operation and maintenance entity is a third party:
  - 1. Prior to sales of any lot or unit served by the activity and within one year of permit issuance, or within 30 days of as-built certification, whichever comes first, the permittee shall submit, as applicable, a copy of the operation and maintenance documents (see sections 12.3 thru 12.3.4 of Volume I) as filed with the Florida Department of State, Division of Corporations, and a copy of any easement, plat, or deed restriction needed to operate or maintain the project, as recorded with the Clerk of the Court in the County in which the activity is located.
  - 2. Within 30 days of submittal of the as-built certification, the permittee shall submit "Request for Transfer of Environmental Resource Permit to the Perpetual Operation and Maintenance Entity" [Form 62-330.310(2)] to transfer the permit to the operation and maintenance entity, along with the documentation requested in the form. If available, an Agency website that fulfills this transfer requirement may be used in lieu of the form.

Permit No: 31-0420933-001-SFI

(h) The permittee shall notify the Agency in writing of changes required by any other regulatory agency that require changes to the permitted activity, and any required modification of this permit must be obtained prior to implementing the changes.

#### (i) This permit does not:

- 1. Convey to the permittee any property rights or privileges, or any other rights or privileges other than those specified herein or in chapter 62-330, F.A.C.;
- 2. Convey to the permittee or create in the permittee any interest in real property;
- 3. Relieve the permittee from the need to obtain and comply with any other required federal, state, and local authorization, law, rule, or ordinance; or
- 4. Authorize any entrance upon or work on property that is not owned, held in easement, or controlled by the permittee.
- (j) Prior to conducting any activities on state-owned submerged lands or other lands of the state, title to which is vested in the Board of Trustees of the Internal Improvement Trust Fund, the permittee must receive all necessary approvals and authorizations under chapters 253 and 258, F.S. Written authorization that requires formal execution by the Board of Trustees of the Internal Improvement Trust Fund shall not be considered received until it has been fully executed.
- (k) The permittee shall hold and save the Agency harmless from any and all damages, claims, or liabilities that may arise by reason of the construction, alteration, operation, maintenance, removal, abandonment or use of any project authorized by the permit.
- (1) The permittee shall notify the Agency in writing:
  - 1. Immediately if any previously submitted information is discovered to be inaccurate; and
  - 2. Within 30 days of any conveyance or division of ownership or control of the property or the system, other than conveyance via a long-term lease, and the new owner shall request transfer of the permit in accordance with rule 62-330.340, F.A.C. This does not apply to the sale of lots or units in residential or commercial subdivisions or condominiums where the stormwater management system has been completed and converted to the operation phase.
- (m) Upon reasonable notice to the permittee, Agency staff with proper identification shall have permission to enter, inspect, sample and test the project or activities to ensure conformity with the plans and specifications authorized in the permit.
- (n) If prehistoric or historic artifacts, such as pottery or ceramics, projectile points, stone tools, dugout canoes, metal implements, historic building materials, or any other physical remains that could be associated with Native American, early European, or American settlement are encountered at any time within the project site area, the permitted project shall cease all activities involving subsurface disturbance in the vicinity of the discovery. The permittee or other designee shall contact

Permit No: 31-0420933-001-SFI

the Florida Department of State, Division of Historical Resources, Compliance Review Section (DHR), at (850)245-6333, as well as the appropriate permitting agency office. Project activities shall not resume without verbal or written authorization from the Division of Historical Resources. If unmarked human remains are encountered, all work shall stop immediately and the proper authorities notified in accordance with section 872.05, F.S. For project activities subject to prior consultation with the DHR and as an alternative to the above requirements, the permittee may follow procedures for unanticipated discoveries as set forth within a cultural resources assessment survey determined complete and sufficient by DHR and included as a specific permit condition herein.

- (o) Any delineation of the extent of a wetland or other surface water submitted as part of the permit application, including plans or other supporting documentation, shall not be considered binding unless a specific condition of this permit or a formal determination under rule 62-330.201, F.A.C., provides otherwise.
- (p) The permittee shall provide routine maintenance of all components of the stormwater management system to remove trapped sediments and debris. Removed materials shall be disposed of in a landfill or other uplands in a manner that does not require a permit under chapter 62-331, F.A.C., or cause violations of state water quality standards.

#### NOTICE OF RIGHTS

This action is final and effective on the date filed with the Clerk of the Department unless a petition for an administrative hearing is timely filed under Sections 120.569 and 120.57, F.S., before the deadline for filing a petition. On the filing of a timely and sufficient petition, this action will not be final and effective until further order of the Department. Because the administrative hearing process is designed to formulate final agency action, the subsequent order may modify or take a different position than this action.

#### Petition for Administrative Hearing

A person whose substantial interests are affected by the Department's action may petition for an administrative proceeding (hearing) under Sections 120.569 and 120.57, F.S. Pursuant to Rules 28-106.201 and 28-106.301, F.A.C., a petition for an administrative hearing must contain the following information:

- (a) The name and address of each agency affected and each agency's file or identification number, if known;
- (b) The name, address, any e-mail address, any facsimile number, and telephone number of the petitioner, if the petitioner is not represented by an attorney or a qualified representative; the name, address, and telephone number of the petitioner's representative, if any, which shall be the address for service purposes during the course of the proceeding; and an explanation of how the petitioner's substantial interests will be affected by the agency determination;
- (c) A statement of when and how the petitioner received notice of the agency decision;
- (d) A statement of all disputed issues of material fact. If there are none, the petition must so indicate:
- (e) A concise statement of the ultimate facts alleged, including the specific facts that the petitioner contends warrant reversal or modification of the agency's proposed action;

Permit No: 31-0420933-001-SFI

(f) A statement of the specific rules or statutes that the petitioner contends require reversal or modification of the agency's proposed action, including an explanation of how the alleged facts relate to the specific rules or statutes; and

(g) A statement of the relief sought by the petitioner, stating precisely the action that the petitioner wishes the agency to take with respect to the agency's proposed action.

The petition must be filed (received by the Clerk) in the Office of General Counsel of the Department at 3900 Commonwealth Boulevard, Mail Station 35, Tallahassee, Florida 32399-3000, or via electronic correspondence at Agency Clerk@dep.state.fl.us. Also, a copy of the petition shall be mailed to the applicant at the address indicated above at the time of filing.

#### Time Period for Filing a Petition

In accordance with Rule 62-110.106(3), F.A.C., petitions for an administrative hearing by the applicant and persons entitled to written notice under Section 120.60(3), F.S., must be filed within 21 days of receipt of this written notice. Petitions filed by any persons other than the applicant, and other than those entitled to written notice under Section 120.60(3), F.S., must be filed within 21 of publication of the notice or within 21 days of receipt of the written notice, whichever occurs first. You cannot justifiably rely on the finality of this decision unless notice of this decision and the right of substantially affected persons to challenge this decision has been duly published or otherwise provided to all persons substantially affected by the decision. While you are not required to publish notice of this action, you may elect to do so pursuant Rule 62-110.106(10)(a).

The failure to file a petition within the appropriate time period shall constitute a waiver of that person's right to request an administrative determination (hearing) under Sections 120.569 and 120.57, F.S., or to intervene in this proceeding and participate as a party to it. Any subsequent intervention (in a proceeding initiated by another party) will be only at the discretion of the presiding officer upon the filing of a motion in compliance with Rule 28-106.205, F.A.C. If you do not publish notice of this action, this waiver will not apply to persons who have not received written notice of this action.

#### Extension of Time

Under Rule 62-110.106(4), F.A.C., a person whose substantial interests are affected by the Department's action may also request an extension of time to file a petition for an administrative hearing. The Department may, for good cause shown, grant the request for an extension of time. Requests for extension of time must be filed with the Office of General Counsel of the Department at 3900 Commonwealth Boulevard, Mail Station 35, Tallahassee, Florida 32399-3000, or via electronic correspondence at Agency Clerk@dep.state.fl.us, before the deadline for filing a petition for an administrative hearing. A timely request for extension of time shall toll the running of the time period for filing a petition until the request is acted upon.

#### Mediation

Mediation is not available in this proceeding.

#### FLAWAC Review

The applicant, or any party within the meaning of Section 373.114(1)(a) or 373.4275, F.S., may also seek appellate review of this order before the Land and Water Adjudicatory Commission under Section 373.114(1) or 373.4275, F.S. Requests for review before the Land and Water Adjudicatory Commission

Permit No: 31-0420933-001-SFI

must be filed with the Secretary of the Commission and served on the Department within 20 days from the date when this order is filed with the Clerk of the Department.

#### Judicial Review

Once this decision becomes final, any party to this action has the right to seek judicial review pursuant to Section 120.68, F.S., by filing a Notice of Appeal pursuant to Florida Rules of Appellate Procedure 9.110 and 9.190 with the Clerk of the Department in the Office of General Counsel (Station #35, 3900 Commonwealth Boulevard, Tallahassee, Florida 32399-3000) and by filing a copy of the Notice of Appeal accompanied by the applicable filing fees with the appropriate district court of appeal. The notice must be filed within 30 days from the date this action is filed with the Clerk of the Department.

#### Permittee Signature

Pursuant to Rule 62-331.052(3)(a)1, a permit becomes effective when it is signed by both the applicant and the Department. Signing indicates, as permittee, you accept and agree to comply with the terms of this permit. You have <u>60 days after receipt of this proposed permit</u> with which to sign and return to the Department for final approval. Failure to return within this timeframe will result in administrative withdrawal of your permit application. After receipt of the signed proposal, the Department will return to you the final signed permit, listing the permit's effective date and expiration date.

(Permittee)	(Date)
(Permittee Name – Printed)	
This permit becomes effective when the design	gnated Department official has signed below.
Executed in West Palm Beach, Florida.	
	STATE OF FLORIDA DEPARTMENT OF ENVIRONMENTAL PROTECTION
	Norva Blanding, MSEM Program Administrator Submerged Lands & Environmental
	Resource Program

Permittee: Indian River County
Permit No: 31-0420933-001-SFI

#### **Attachments:**

Project Drawings, 7 pages

Construction Commencement Notice/Form 62-330.350(1)

Construction Completion and Inspection Certification for Activities Associated With a As-built Certification and Request for Conversion to Operational Phase/ Form 62-330.310(1)

Request for Transfer to the Perpetual Operation Entity/Form 62-330.310(2)

Request to Transfer Permit/Form 62-330.340(1)

Operation and Maintenance Inspection Certification/Form 62-330.311(1)

#### **Copies furnished to:**

Indian River County Engineering- Infrastructure Project Manager, Rob Skok, <a href="mailto:rskok@ircgov.com">rskok@ircgov.com</a> U.S. Environmental Protection Agency

FDEP- Norva Blandin, Danielle Sattelberger, David White, Ariel Duhart, SED\_Compliance@dep.state.fl.us

#### CERTIFICATE OF SERVICE

The undersigned hereby certifies that this permit, including all copies, were mailed before the close of business on \_\_\_\_\_\_\_\_, to the above listed persons.

#### FILING AND ACKNOWLEDGMENT

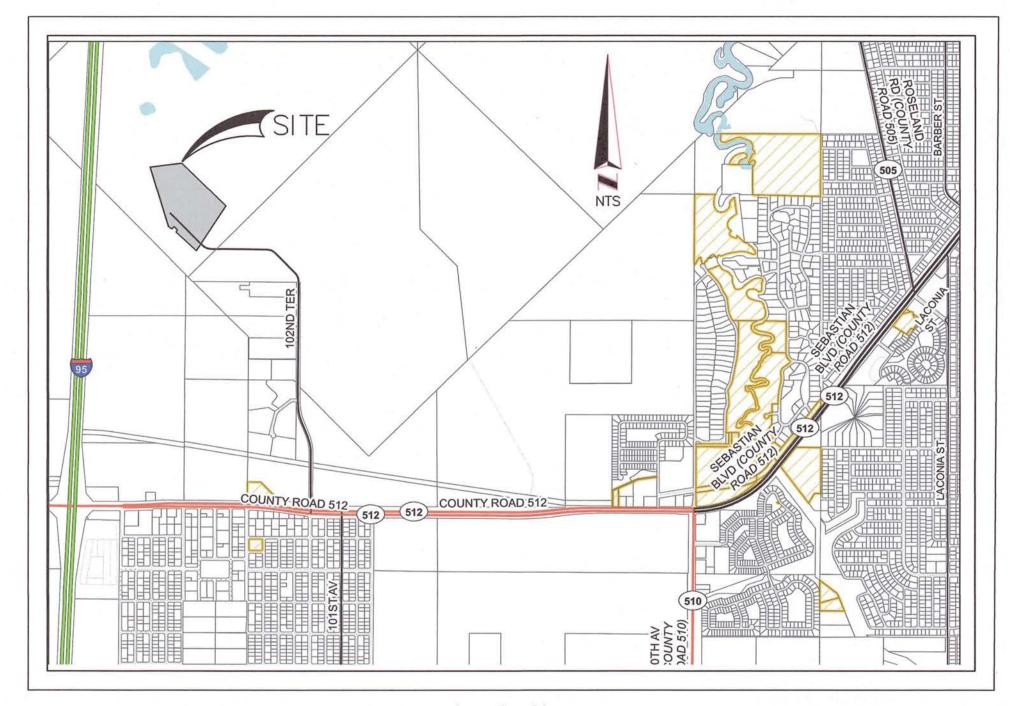
FILED, on this date, under 120.52(7) of the Florida Statutes, with the designated Department Clerk, receipt of which is hereby acknowledged.



## INDIAN RIVER COUNTY

# BOARD OF COUNTY COMMISSIONERS SPORTING CLAYS FACILITY IMPROVEMENTS INDIAN RIVER COUNTY PUBLIC SHOOTING RANGE

**COUNTY PROJECT #1847** 



Location Map



PREPARED BY
INDIAN RIVER COUNTY
PUBLIC WORKS DEPARTMENT
ENGINEERING DIVISION
1801 27TH STREET, VERO BEACH, FLORIDA 32960

PREPARED FOR
THE BOARD OF COUNTY COMMISSIONERS
INDIAN RIVER COUNTY, FLORIDA
JOSEPH E. FLESCHER, CHAIRMAN
PETER D. O'BRYAN, VICE CHAIRMAN
COMMISSIONER SUSAN ADAMS
COMMISSIONER JOE EARMAN
COMMISSIONER LAURA MOSS
JASON E. BROWN, COUNTY ADMINISTRATOR
RICHARD B. SZPYRKA, PUBLIC WORKS DIRECTOR
JAMES W. ENNIS, ASSISTANT PUBLIC WORKS DIRECTOR

#### SHEET INDEX

- 1 COVER SHEET
- 2 GENERAL NOTES AND STANDARD ABBREVIATIONS
- 3 TYPICAL SECTIONS AND SITE DATA
- 4 PLAN SHEET TRAIL No. 1
- 5 PLAN SHEET TRAIL No. 2
- 6 SWPPP
- 7 TOPOGRAPHIC SURVEY WITH AERIAL


#### PLAN REVISION SUMMARY

- REVISE SHOOTING STATION LOCATIONS 1-01, 1-06, 1-14, 1-15, 1-18, 1-19, AND 1-20 TRAIL No. 1, SHEET 4 OF 7 05/11/2022
- REVISE SHOOTING STATION LOCATIONS 2-03, 2-04, 2-08
  AND 2-09 TRAIL No. 2, SHEET 5 OF 7
- REVISE ITEM No.4 ON SUMMARY TABLE, SHEET 3 OF 7 06/10/2022
- ADDED NOTE No. 6 / TYPICAL SECTION A-A AND ITEM No. 4 ON SUMMARY TABLE ADDED (1" TO 2" NOMINAL DIAMETER SCREENED), SHEET 3 OF 7 / 06/13/2022





NO.	REVISION	DATE	BY	INDIAN RIVER COUNTY
				1801 27TH STREET
				VERO BEACH, FL 32960 (772) 567-8000



					_
CHECKED BY:	R. SKOK	SECTION: 25/26	FIELD BOOK:	DATE: 12/29/2021	
DRAWN BY:	R. INGLETT	TOWNSHIP:	N/A PAGE:	PROJECT NUMBER	
APPROVED BY:	R. SZPYRKA	RANGE:	N/A	IRC-1847	

Sporting Clays Facility Improvements
For The Indian River County Public Shooting Range
Section's 25 and 26, Flemming Grant


		_	East	P or Plan	Plan Quantity
AASHTO	American Association of State Highway and Transportation Officials	E El es Elev	Elevation	Pavt.	Pavement
Abd.	Abandoned	El. or Elev.		PC	Point of Curvature
	Asphaltic Concrete	Elec.	Electric	PCC	Point of Compound Curvature
AC or Asph. Conc.		Engr.	Engineer	PE	Professional Engineer
Adj.	Adjust	EOP	Edge of Pavement		Perforated
Al	Aluminum	Eq.	Equation or Equal	PERF.	Profile Grade Line
Approx.	Approximate	ERCP	Eliptical Reinforced Concrete Pipe	PGL	
Asph.	Asphalt	Esmt.	Easement	PI	Point of Intersection
ASTM	American Society for Testing Materials	Est. or Estm.	Estimate	PL or P	Property Line
Ave.	Avenue	EW	Endwall	PP	Power Pole
7,100.			Excavation	PRC	Point of Reverse Curvature
B/C, B.C.	Back of Curb	Exc. or Excav.		Proj.	Project
	Bituminous Coated Corrugated Metal Pipe	Exist.	Existing	PRM	Permanent Reference Monument
BCCMP					Pounds Per Square Inch
BE	Buried Electric	F or Final	Final Quantity	PSI or psi	
Beg.	Begin	FDOT	Florida Department of Transportation	PT	Point of Tangency
Bk.	Back	FE	Floor Elevation	PVC	Polyvinyl Chloride
BL, BLC	Base Line, Base Line Control	FH	Fire Hydrant	PVI	Point of Vertical Intersection
Bldg.	Building	FM	Force Main		
Blvd.	Boulevard		Fiber Optics Cable	R or Rad.	Radius
	Benchmark	FOC	Fibel Optics Cable	R or Rng.	Range
BM				RCP	Reinforced Concrete Pipe
Brg.	Bearing	GM	Gas Main		Reinforced Concrete Pipe Arch
BT	Buried Telephone Cable or Duct	GPS	Global Positioning System	RCPA	
		Gr.	Grade, Guardrail or Grate	Rd.	Road
C & G	Curb and Gutter	0	Contractive A December Contract No. 1970.	Req. or Reqd.	Required
CAP	Corrugated Aluminum Pipe	Hdwl.	Headwall	Res.	Residence
CATV	Cable Television		Handrail	RR	Railroad
	Catch Basin	Hndrl.		Rt.	Right
CB	Concrete Box Culvert	Hse.	House	R/W, ROW	Right of Way
CBC		Hwy.	Highway	R/VV, ROVV	ragin or way
CBS	Concrete Box Structure			-	0 11
CD	Cross Drain	I.R.F.W.C.D.	Indian River Farms Water Control District	S	South
CI	Cast Iron	Inv.	Invert	SAN or San.	Sanitary
CIP	Cast Iron Pipe	IP.	Iron Pipe	SD	Side Drain, Storm Drain
CIPL	Cast in Place	II.	non ripo	Sect.	Section
Cl. or Clear	Clearance		Length, Length of Curve, Left	Sht.	Sheet
	Center Line	L_		Shldr.	Shoulder
CL, C/L or Q		LBR	Limerock Bearing Ratio		Specification
CM	Concrete Monument	LF	Linear Foot/Feet	Spec.	·
CMP	Corrugated Metal Pipe	Lt.	Left	Sq. Ft., SF or S.F.	Square Foot
CMPA	Corrugated Metal Pipe Arch			Sq. Yd., SY or S.Y.	Square Yard
Co.	County or Company	Max.	Maximum	SR or S.R.	State Road
Con.	Connect or Connection	MES	Mitered End Section	SS	Sanitary Sewer
Conc.	Concrete	MH	Manhole	St. or ST.	Street
	Construct or Construction		Miles Per Hour	Sta.	Station
Const.		MPH or mph	Willes Fel Houl	SW or Swk.	Sidewalk
Contr.	Contractor		V 5 20 20 -	SVV OI SWK.	Oldewalle
Coord.	Coordinate	N	North	_	Tanant
Cor.	Corner	NA or N/A	Not Applicable	T	Tangent
CP	Concrete Pipe	N & C	Nail & Cap	T, TWP or Twp.	Township
Culv.	Culvert	NGVD	National Geodetic Vertical Datum of 1929	TBM	Temporary Bench Mark
CY	Cubic Yard	NIC	Not in Contract	TCE	Temporary Construction Easement
01			Not to Scale	Tel.	Telephone
	Degree of Curvature	NTS	Not to ocale	Тур.	Typical
D				Typ.	, , p
DBI	Ditch Bottom Inlet	OC or O.C.	On Center	110	Underground
Dept.	Department	OE	Overhead Electric	UG	Underground
DT	Ditch	OH	Overhead	Util.	Utilities
Dia. or D	Diameter				
DIP	Ductile Iron Pipe			VC	Vertical Curve
DOT	Department of Transportation				
	Drive			W	West
Dr. or DR.				VVM	Water Main
Drwy.	Driveway			A AIAI	**************************************
Dwg.	Drawing			V	Cross Section
				Xsec.	Closs Section

- CONTRACTOR IS RESPONSIBLE FOR CHECKING ACTUAL SITE CONDITIONS BEFORE STARTING CONSTRUCTION. ANY DISCREPANCIES ON THE DRAWINGS SHALL BE BROUGHT TO THE ATTENTION OF THE COUNTY BEFORE COMMENCING WORK.
- CONTRACTOR SHALL OBTAIN COPIES OF ALL REQUIRED PERMITS BEFORE COMMENCING WORK. CONTRACTOR SHALL REVIEW ALL PERMIT CONDITIONS AND PERFORM ALL WORK IN ACCORDANCE WITH SAID CONDITIONS.
- NO FIELD CHANGES OR DEVIATIONS FROM THE APPROVED PLANS SHALL BE MADE WITHOUT PRIOR WRITTEN APPROVAL OF THE COUNTY.
- EROSION CONTROL FENCING MUST BE IN PLACE PRIOR TO ANY GROUND DISTURBANCE.
- 5. CONTRACTOR SHALL BE THOROUGHLY FAMILIAR WITH THE PROJECT PLANS AND SPECIFICATIONS AND ALL LOCAL, STATE AND FEDERAL AGENCY REQUIREMENTS FOR CONSTRUCTION OF THE PROPOSED IMPROVEMENTS PRIOR TO CONSTRUCTION.
- THE PRESENCE OF GROUND WATER SHOULD BE ANTICIPATED ON THIS PROJECT. CONTRACTOR SHALL PLAN ACCORDINGLY.
- 7. CONSTRUCTION STAKING SHALL BE PERFORMED BY THE CONTRACTOR.
- 8. IT IS THE CONTRACTORS RESPONSIBILITY TO MAINTAIN THE BASELINE OF CONSTRUCTION THROUGHOUT THE PROJECT.
- ALL DISTURBED AREAS SHALL BE RESTORED TO ORIGINAL CONDITION UNLESS NOTED OTHERWISE.
- CONTRACTOR SHALL INFORM THE COUNTY, IN WRITING, IMMEDIATELY UPON ANY ENCOUNTERED CONFLICTS DURING CONSTRUCTION.
- 11. THE CONTRACTOR SHALL KEEP AND MAINTAIN RECORD DRAWINGS OF THE PROJECT SITE AT ALL TIMES WHICH SHALL BE ANNOTATED BY THE CONTRACTOR DEPICTING ANY CHANGES MADE IN THE FIELD WHICH DIFFER FROM THE CONTRACT DRAWINGS, RECORD DRAWINGS SHALL INCLUDE, BUT NOT LIMITED TO, INVERT ELEVATIONS OF CULVERTS. CONTRACTOR SHALL SUBMIT COMPLETE AND FINAL RECORD DRAWINGS TO ENGINEER UPON COMPLETION OF PROJECT AND PRIOR TO FINAL INSPECTION AND FINAL PAYMENT.


Permit Number

31-0420933-001-SFI

Southeast District



				1	DUVED	COLLAIT
NO.	REVISION	DATE	BY	INDIAN	RIVER	COUNT
NO.				180	1 27TH ST	REET
				VERC	BEACH, F	L 32960
				(7	772) 567-80	00

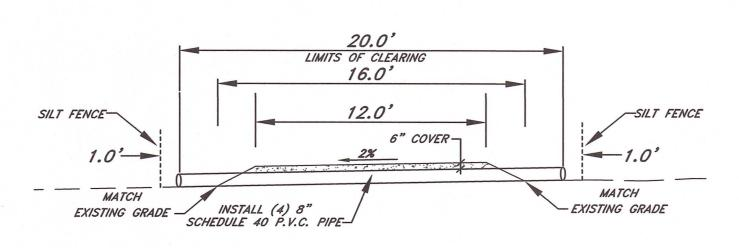


						_
	CHECKED BY:	R. SKOK	SECTION: 25/26	FIELD BOOK: N/A	DATE: 12/29/2021	
=	DRAWN BY:	R. INGLETT	TOWNSHIP:	PAGE:	PROJECT NUMBER	
	APPROVED BY:	R S7PYRKA	RANGE:	N/A	IRC-1847	

Sporting Clays Facility Improvements
For The Indian River County Public Shooting Range
Section's 25 and 26, Flemming Grant

#### **GENERAL NOTES:**

- 1. ELEVATIONS ALL ELEVATIONS AND BENCHMARK INFORMATION REFER TO THE NORTH AMERICAN VERTICAL DATUM, 1988 (NAVD88).
- 2. ANY GOVERNMENTAL LAND CORNER OR SURVEY MONUMENTATION WITHIN THE LIMITS OF CONSTRUCTION IS TO BE PROTECTED. IF IN DANGER OF DAMAGE, THE CONTRACTOR SHALL
  - INDIAN RIVER COUNTY SURVEYOR DAVID SCHRYVER (772) 226-1386
- 3. THE CONTRACTOR SHALL CALL "SUNSHINE STATE ONE-CALL" AT 1-800-432-4770, 48 HOURS PRIOR TO DIGGING FOR FIELD LOCATION OF UNDERGROUND UTILITIES.
- 4. ALL WORK SHALL BE DONE IN A WORKMANLIKE MANNER AND SHALL CONFORM TO ALL APPLICABLE, COUNTY, STATE OR FEDERAL REGULATIONS AND/OR CODES. THE CONTRACTOR SHALL BE RESPONSIBLE FOR OBTAINING ALL LICENSES REQUIRED PRIOR TO INITIATING WORK.
- 5. ATTENTION IS DIRECTED TO THE FACT THAT THESE PLANS MAY HAVE BEEN CHANGED IN SIZE BY REPRODUCTION. THIS MUST BE CONSIDERED WHEN OBTAINING SCALED DATA.
- 3 6. SHELL SHALL BE SCREENED WITH A NOMINAL DIAMETER OF 1 TO 2 INCHES.



TYPICAL SECTION AA-AA CROSS DRAIN SCALE: 1"=5'

12.0

SCHEDULE 40 P.V.C. PIPE

TYPICAL SECTION AA-AA

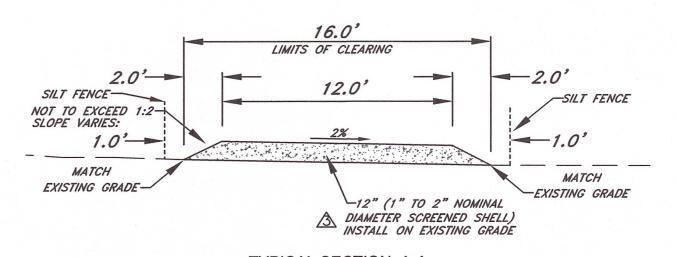
**PLAN VIEW** 

SCALE: 1"=5'

WHERE SHOWN ON PLANS

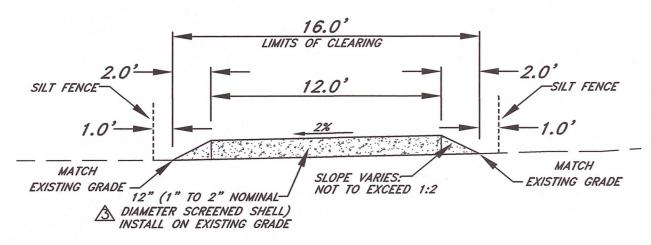
SILT FENCE

1.0'-(TYP.)



TYPICAL SECTION A-A SCALE: 1"=5"

SHOOTING TRAIL No. 1 SLOPES EAST



TYPICAL SECTION A-A SCALE: 1"=5"

SHOOTING TRAIL No. 2 SLOPES WEST

AREA OF DEVELOPMENT

LENGTH OF TRAIL #1 = 2,261 LENGTH FEET LENGTH OF TRAIL #2 = 1,450 LENGTH FEET

Description

MOBILIZATION

1" TO 2" NOMINAL DIAMETER SCREENED SHELL, 12" THICK IN PLACE

ADS HDPE STORM (18" DIAMETER)

**EROSION AND WATER POLLUTION CONTROL** 

SELECTIVE CLEARING AND GRUBBING

8" SCHEDULE 40 P.V.C. (20' LENGTHS) (4 PER LOCATION)

SILT - FENCE

RECORD DRAWINGS/AS-BUILT DRAWINGS

SITE DATA

PROJECT NAME:

INTENDED USE:

OWNER/APPLICANT:

TAX PARCEL NO.

FLOOD ZONE:

ZONING/FUTURE LAND USE:

PROJECT ADDRESS:

3,711 TOTAL LENGTH FEET

AREA OF CUL-DE-SACS = 1460 SQUARE FEET

TRAIL AREA = 59,376 SQUARE FEET

SHOOTING STATIONS AREA = 5,184 SQUARE FEET TOTAL AREA OF DEVELOPMENT = 66,020 SQUARE FEET (1.52 ACRES)

START & COMPLETION DATES: MARCH 2022 / JUNE 2022

AREA OF WETLAND IMPACT = 33,375 SQUARE FEET (0.78 ACRES)

#### REQUIRED PERMITS

I.R.C. SITE PLAN (ADMINISTRATIVE APPROVAL) ST. JOHNS RIVER WATER MANAGEMENT DISTRICT ERP PERMIT FDEP 404

#### PROJECT INFORMATION

PROJECT CONSISTS OF THE CONSTRUCTION OF 16' WIDE, 2" SHELL WALKING/CART PATHS Permit Number AND 35 SHOOTING STATIONS WINDING AROUND EXISTING TREE AND TOPOGRAPHIC FEATURES. 31-0420933-001-SFI NO TREES OVER 4" IN DIAMETER. WILL BE REMOVED.

Quantity Unit Unit Price | Amount

2,960 LF

8,320 LF

FLOOD ZONE 'X' AND 'A' - MAP NUMBER 12061C0095 H (DATED DECEMBER 4,2012)

INDIAN RIVER COUNTY PUBLIC SHOOTING RANGE

INDIAN RIVER COUNTY PUBLIC WORKS DEPARTMENT RICHARD B. SZPYRKA, P.E., PUBLIC WORKS DIRECTOR

SPORTING CLAYS COURSE EXPANSION

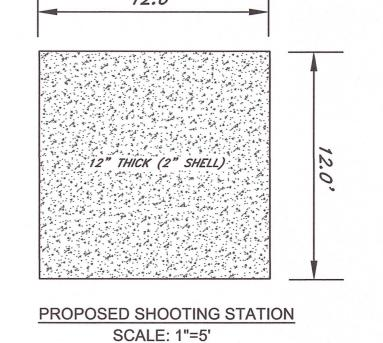
SHOTGUN SPORTING CLAYS COURSE

10455 102ND TERRACE SEBASTIAN, FL 32958

1801 27TH STREET VERO BEACH, FL 32960

00-30-38-00001-0250-00001.0

(772) 226-1234



No. CHARLES AND A LICENSE AND A LAIZE AND	
STATE OF STA	

4	REVISED AREA OF IMPACT PER FDEP	08/07/2023	RLI	
NO.	REVISION	DATE	BY	Ti
2	REVISE ITEM No. 4 ON SUMMARY TABLE	06/10/2022	RLI	
3	ADDED NOTE No. 6 / TYPICAL SECTION A-A AND ITEM No. 4 ON SUMMARY TABLE			
	ADDED (1" TO 2" NOMINAL DIAMETER SCREENED)	06/13/2022	RLI	

INDIAN RIVER COUNTY 1801 27TH STREET VERO BEACH, FL 32960 (772) 567-8000

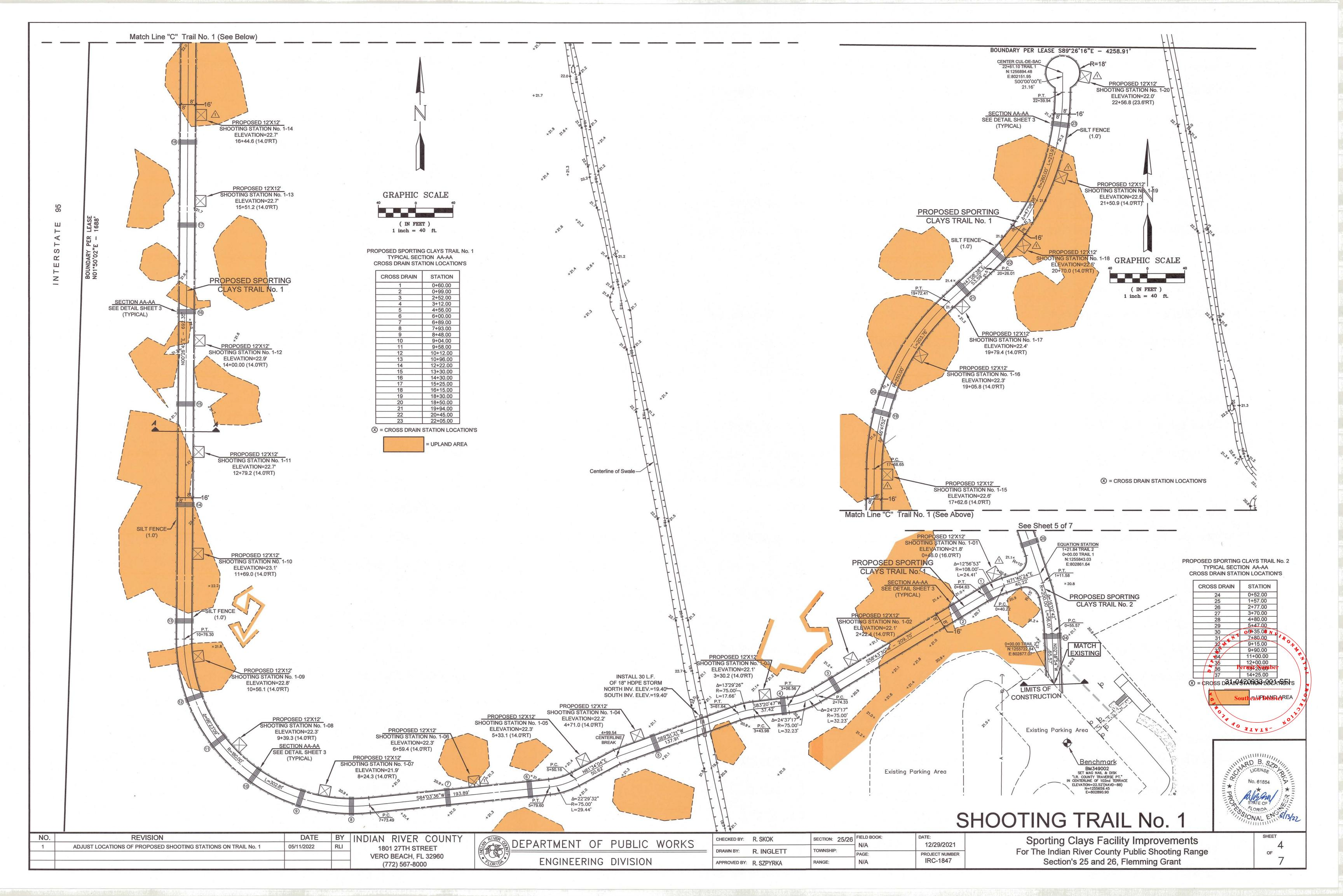
RIVER	DEPARTMENT	OF	PUBLIC	WORKS	
FLORIDA	ENGINEER	ING	DIVISION		

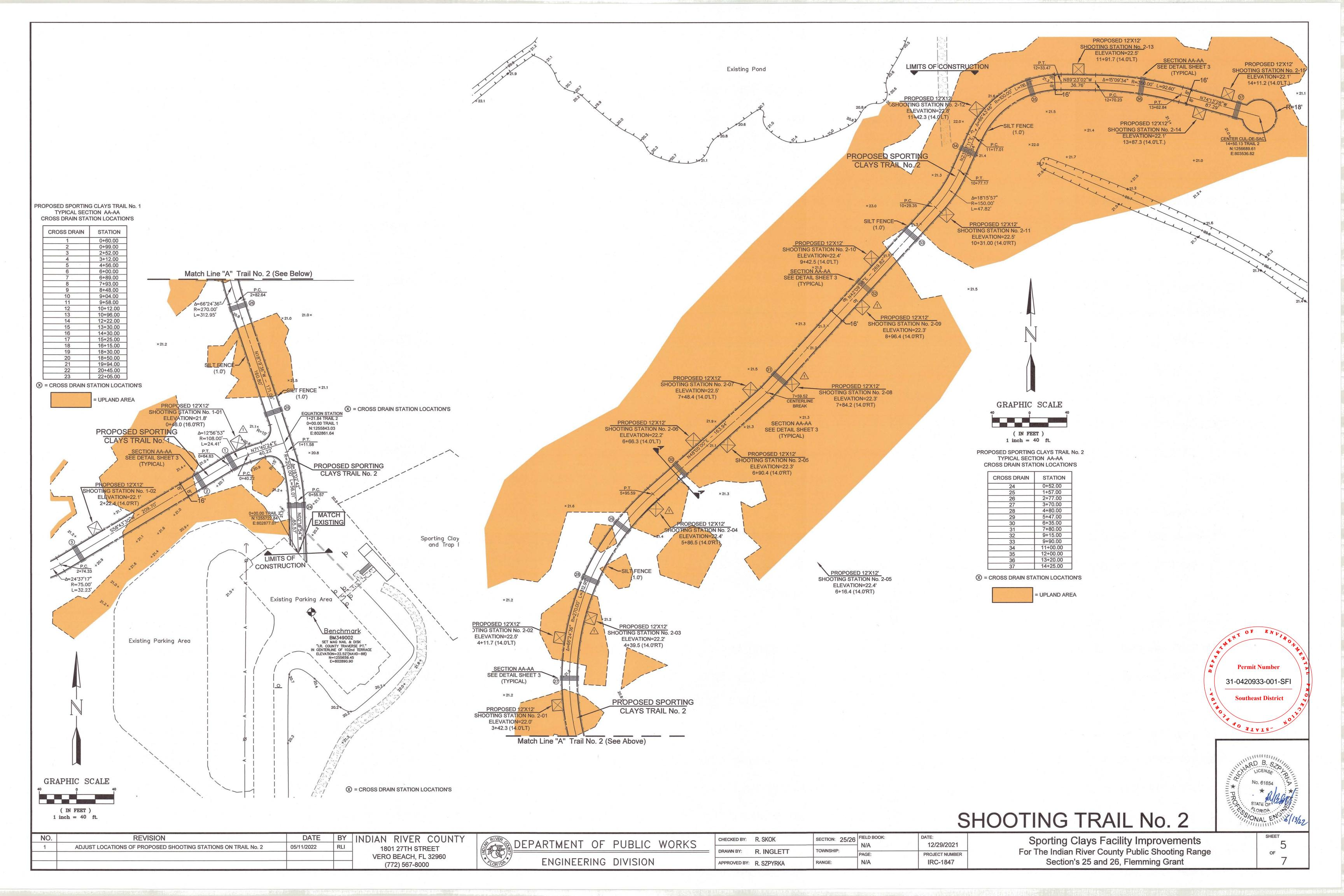
-SILT FENCE

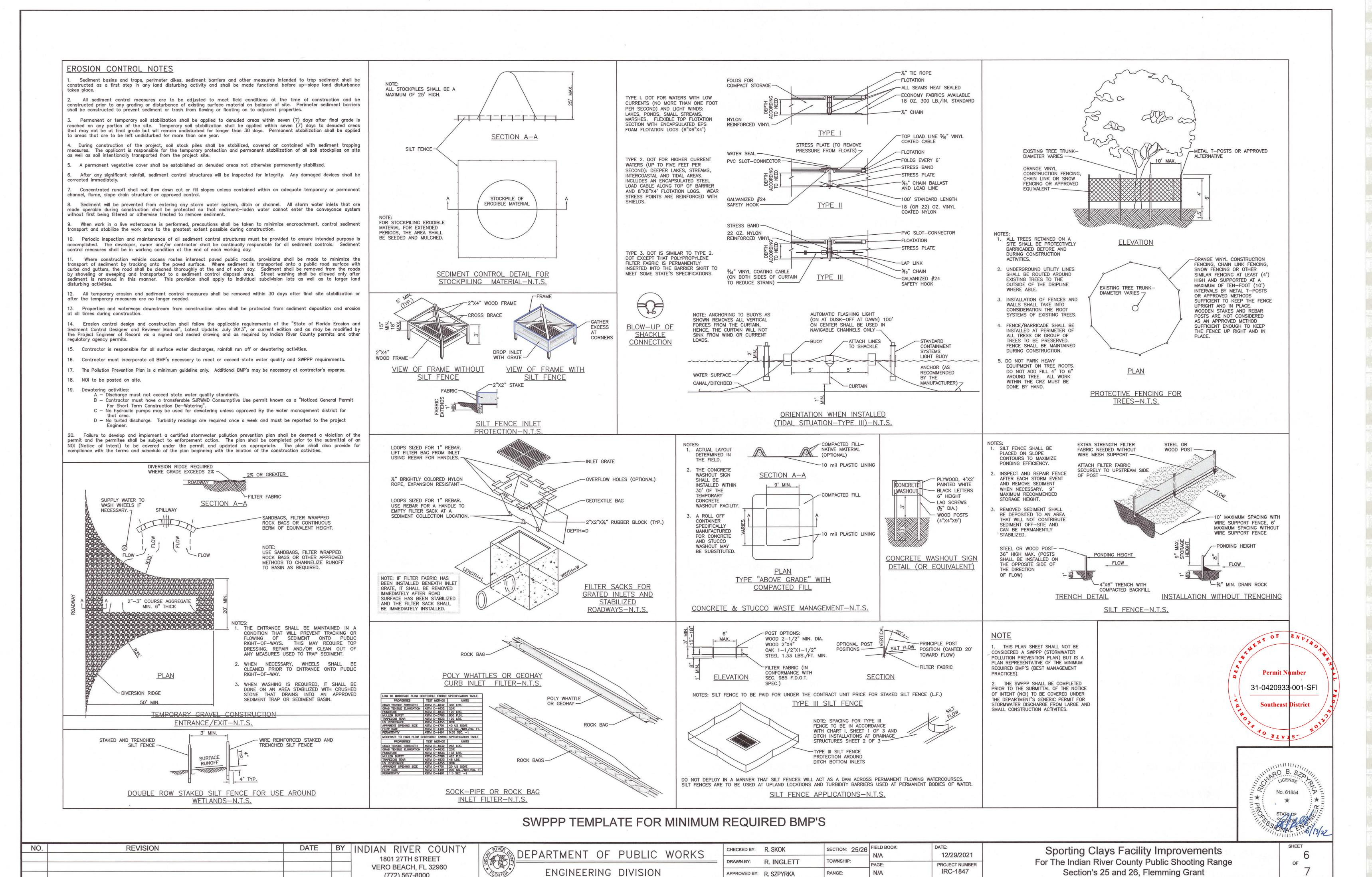
(TYP.)

						A STATE OF THE PARTY OF THE PAR
	CHECKED BY:	R. SKOK	SECTION: 25/26	FIELD BOOK:	DATE: 12/29/2021	
=	DRAWN BY:	R. INGLETT	TOWNSHIP:	N/A PAGE:	PROJECT NUMBER	
	APPROVED BY:	R. SZPYRKA	RANGE:	N/A	IRC-1847	

**Sporting Clays Facility Improvements** For The Indian River County Public Shooting Range Section's 25 and 26, Flemming Grant







APPROVED BY: R. SZPYRKA

(772) 567-8000

# TOPOGRAPHIC SURVEY FOR: INDIAN RIVER COUNTY ENGINEERING DIVISION SURVEY SECTION



INDIAN RIVER COUNTY SHOOTING RANGE, INDIAN RIVER COUNTY PROJECT NO. 1847 SECTION'S 25 AND 26, FLEMMING GRANT

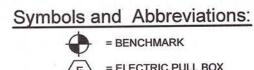


- THE SYMBOLS (FOR GRAPHICAL PURPOSE) ARE NOT DRAWN TO SCALE.
- 11. THE MEASUREMENTS FOR THIS SURVEY WERE MADE UTILIZING CONVENTIONAL AND REAL TIME GLOBAL POSITIONING SYSTEM, LEICA TCR 1203 TOTAL STATION, LEICA NAK AUTOMATIC LEVEL AND A
- 12. ALL MEASUREMENTS SHOWN HEREON AND TAKEN FOR THE PREPARATION OF THIS SURVEY ARE IN U.S. SURVEY FEET.
- 13. THIS SURVEY IS INTENDED TO BE DISPLAYED AT A SCALE OF 1"=100'.

B.E. = BURIED ELECTRIC BLDG = BUILDING

(C) = CALCULATED

14. THIS PARCEL SHOWN HEREON CONTAINS APPROXIMATELY 1000 TREES 6" OR LARGER AND WETLANDS THAT ARE NOT SHOWN PER THE SCOPE OF SERVICES FOR THIS SURVEY.



E = ELECTRIC PULL BOX = GUY ANCHOR W = MONITORING WELL = WOOD POWER POLE

ASPHALT SURFACE

C/L = CENTERLINE C.M.P. = CORRIGATED METAL PIPE CONC = CONCRETE E = EASTING ELEV = ELEVATION CONCRETE SURFACE F.F. = FINISHED FLOOR INV = INVERT (L) = LEASE SPORTING CLAYS-L.F. = LINEAR FEET = SPOT ELEVATION MAG = MAGNETIC OF EN N = NORTHING-0E-0E-0E-0E- = OVERHEAD ELECTRIC LINE N&D = NAIL AND DISK SWK = SIDEWALK + + + = TOP OF BANK W/ = WITH= UPLAND AREAS Permit Numb CLAYS, SKEET & TRAP RANGE 21.5 (NOT VALID WITHOUT THE SIGNATURE AND ORIGINAL RAISED 31-0420933-001-\$FI SEAL OF A FLORIDA LICENSED SURVEYOR AND MAPPER) I HEREBY CERTIFY THAT THE TOPOGRAPHIC SURVEY SHOWN HEREON WAS COMPLETED IN THE TOPOGRAPHIC SURVEY SHOWN HEREON NOT LOCATED MY DIRECTION AND SAID TOPOGRAPHIC SURVEY IS TRUE AND CORRECT TO THE BEST OF MY KNOWLEDGE AND BELIEF. 124 L.F. OF 12" C.M.P I FURTHER CERTIFY THAT THIS TOPOGRAPHIC SURVEY MEETS THE REQUIREMENTS FOR THE STANDARDS OF PRACTICE, AS ESTABLISHED IN CHAPTER 5J-17, FLORIDA ADMINISTRATIVE, CODE PURSUANT TO SECTION 472.027 FLORIDA STATE STATUTES. DAVID M. SILON
INDIAN RIVER ASSISTANT COUNTY SURVEYOR DATE OF SIGNATURE FLORIDA CERTIFICATE NO. 6139 INDIAN RIVER COUNTY SHOOTING RANGE SECTION: 25/26 FIELD BOOK: CHECKED BY: D. SILON DATE BY INDIAN RIVER COUNTY REVISION DEPARTMENT OF PUBLIC WORKS 03-18-2021 STANTON 5 **Sporting Clays Stations FLEMMING 1801 27TH STREET** DRAWN BY: R. INGLETT PROJECT NUMBER Topographic Survey VERO BEACH, FL 32960 IRC-1847 ENGINEERING DIVISION GRANT APPROVED BY: D. SCHRYVER (772) 567-8000

#### **CONSTRUCTION COMMENCEMENT NOTICE**

**Instructions**: In accordance with Chapter 62-330.350(1)(d), F.A.C., complete and submit this form at least 48 hours prior to commencement of activity authorized by permit.

	Application No.				
Project Name	Phase				
Construction of the system authorized	by the above referenced Environmenta	al Resource			
Permit and Application, is expected to	commence on	, 20			
and will have an estimated completion	n date of				
the permit, District staff should be so	action commencement date is not known on notified in writing. As soon as a construction commencement	struction commencement date is			
Permittee's or Authorized Agent's Signature	Company				
Print Name	Title	Date			
E-mail		Phone Number			









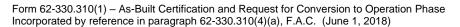




### As-Built Certification And Request for Conversion to Operation Phase

Instructions: Complete and submit this page within 30 days of completion of the entire project, or any independent portion of the project, as required by the permit conditions. The operation phase of the permit is effective when the construction certification for the entire permit/application is approved by the Agency. If the final operation and maintenance entity is not the permittee, the permittee shall operate the project, system, works, or other activities temporarily until such time as the transfer to the operation entity is finalized (use Form 62-330.310(2)).

Perr	nit No:	Application N	lo:	Permitt	ee:			
Proj	ect Name:	Phase or Ind	ependent Portion (if	applicable):				
ΙHΕ	EREBY CERTIFY THAT	(please check	only one box):					
	To the best of my knowledge in substantial conformance minor deviations will not pre Chapter 62-330, F.A.C. Atta conditions, other than long t	with the plans sp event the project ched are docum	ecifications and cond from functioning in c ents to demonstrate s	ditions permitte compliance with satisfaction of the	d by the Agency. Any h the requirements o			
	specifications permitted by project from functioning in continuous permitting agency to determ with Rule 62-330.315, F.A.	the Agency. Any ompliance with thine whether a rec.) Attached is demonstrate sa	OT completed in substantial conformance with the plans and ney. Any deviations or independent phasing will not prevent the ce with the requirements of Chapter 62-330, F.A.C. (Contact the ther a modification of the permit will be required in accordance ched is a description of substantial deviations, a set of as-buil strate satisfaction of the outstanding permit conditions, other than requirements.					
_	Construction of the project specifications permitted by the functioning in compliance corrections to the project and to the operation phase can substantial deviations are at	he Agency. Ther with the require d/or a modification to the approved tached.	e are substantial devenents of Chapter 6 on of the permit will like I at this time. As-bu	viations that pre 52-330, F.A.C. kely be required ilt or record dr	event the project from I acknowledge thad, and that conversion			
	activities that require certif	ication by a reg	•	al <i>:</i>	<b>(</b>			
By:	Signature		(Print Name)		(Fla. Lic. or Reg. No.)			
	(Company Name)		(Company Address)					
	(Telephone Number)		(Email Address)					
	AFFIX SEAL		(Date)					
For	activities that do not requir	e certification b	y a registered prof	essional:				
Ву:	Signature		(Print Name)					
	(Company Name)		(Company Address)					
		SUWAINIS						



(Telephone Number)













(Date)

#### **Drawings and Information Checklist**

#### Following is a list of information that is to be verified and/or submitted by the Registered Professional or Permittee:

- 1. All surveyed dimensions and elevations shall be certified by a registered Surveyor or Mapper under Chapter 472, F.S.
- 2. The registered professional's certification shall be based upon on-site observation of construction (scheduled and conducted by the registered professional of record or by a project representative under direct supervision) and review of as-built drawings, with field measurements and verification as needed, for the purpose of determining if the work was completed in accordance with original permitted construction plans, specifications, and conditions.
- 3. If submitted, the as-built drawings are to be based on the permitted construction drawings revised to reflect any substantial deviations made during construction. Both the original design and constructed condition must be clearly shown. The plans need to be clearly labeled as "as-built" or "record" drawings that clearly highlight (such as through "red lines" or "clouds") any substantial deviations made during construction. As required by law, all surveyed dimensions and elevations required shall be verified and signed, dated, and sealed by an appropriate registered professional. The following information, at a minimum, shall be verified on the as-built drawings, and supplemental documents if needed:
  - a. Discharge structures Locations, dimensions and elevations of all, including weirs, orifices, gates, pumps, pipes, and oil and grease skimmers:
  - b. Detention/Retention Area(s) Identification number, size in acres, side slopes (h:v), dimensions, elevations, contours, or cross-sections of all, sufficient to determine stage-storage relationships of the storage area and the permanent pool depth and volume below the control elevation for normally wet systems,
  - c. Side bank and underdrain filters, or exfiltration trenches locations, dimensions, and elevations of all, including clean-outs, pipes, connections to control structures, and points of discharge to receiving waters;
  - d. System grading dimensions, elevations, contours, final grades, or cross-sections to determine contributing drainage areas, flow directions, and conveyance of runoff to the system discharge point(s);
  - e. Conveyance dimensions, elevations, contours, final grades, or cross-sections of systems utilized to divert off-site runoff around or through the new system;
  - f. Benchmark(s) location and description (minimum of one per major water control structure);
  - g. Datum- All elevations should be referenced to a vertical datum clearly identified on the plans, preferably the same datum used in the permit plans.
- 4. Wetland mitigation or restoration areas Show the plan view of all areas, depicting a spatial distribution of plantings conducted by zone (if plantings are required by permit), with a list showing all species planted in each zone, numbers of each species, sizes, date(s) planted, and identification of source of material; also provide the dimensions, elevations, contours, and representative cross-sections depicting the construction.
- 5. A map depicting the phase or independent portion of the project being certified, if all components of the project authorized in the permit are not being certified at this time.
- 6. Any additional information or outstanding submittals required by permit conditions or to document permit compliance, other than long-term monitoring or inspection requirements.

## Request for Transfer of Environmental Resource Permit to the Perpetual Operation and Maintenance Entity

Instructions: Complete this form to transfer to the permit to the operation and maintenance entity. This form can be completed concurrently with, or within 30 days of approval of, the As-Built Certification and Request for Conversion to Operation Phase (Form 62-330.310(1)). Please include all documentation required under Section 12.2.1(b) of Applicant's Handbook Volume I (see checklist below). Failure to submit the appropriate final documents will result in the permittee remaining liable for operation and maintenance of the permitted activities.

Permit No.:	Application No(s)			
Project Name:	Phase (if applicat	ole):		
	er: The permittee requests t	that the permit be transferred to the legal entity		
Ву:				
Signature of Permit	tee	Name and Title		
Company Name		Company Address		
Phone/email addre	 SS	City, State, Zip		
legal entity agrees to	operate and maintain the wo ions of Chapter 62-330, Flori	intenance Responsibility: The below-named orks or activities in compliance with all permit ida Administrative Code (F.A.C.) and Applicant's		
The operation and maintenance entity does not need to sign this form if it is the same entity that was approved fo operation and maintenance in the issued permit.				
prior to conducting su		permitted activities shall be applied for and obtained		
By: Signature of Repre	esentative of O&M Entity	Name of Entity for O&M		
Name and Title		Address		
Email Address		City, State, Zip		
Phone	<del></del>	Date		
Enclosed are the follow	ing documents, as applical	ble:		
Copy of recorded tran management system Copy of all recorded p Copy of recorded decl	sfer of title to the operating ending is located (unless dedicated lats	ntity for the common areas on which the stormwater by plat) trictions, amendments, and associated exhibits		
OF PAT OF	Part Property Propert			













A Completed documentation that the operating entity meets the requirements of Section 12.3 of Environmental Resource Permit Applicant's Handbook Volume I. (Note: this is optional, but aids in processing of this request)













## Request to Transfer Environmental Resource and/or State 404 Program Permit

Instructions: To be completed, executed, and submitted by the new owner to the Agency within 30 days after any transfer of ownership or control of the real property where the permitted activity is located.

Use of this form is not required when a valid ERP permit is in the operation and maintenance phase. In such case, the owner must notify the Agency in writing within 30 days of a change in ownership or control of the entire real property, project, or activity covered by the permit. The notification may be by letter or email, or through use of this form, and must be sent to the office that issued the permit. A processing fee is not required for this notice. The permit shall automatically transfer to the new owner or person in control, except in cases of abandonment, revocation, or modification of a permit as provided in Sections 373.426 and 373.429, F.S. (2013). If a permittee fails to provide written notice to the Agency within 30 days of the change in ownership or control, or if the change does not include the entire real property or activity covered by the permit, then the transfer must be requested using this form.

Application No(s).:

Phase of Project (if applicable):  It hereby notify the Agency that I have acquired ownership or control of the land on which the permitted system is locate through the sale or other legal transfer of the land. By signing below, I hereby certify that I have sufficient real proper interest or control in the land in accordance with subsection 4.2.3(d) of Applicant's Handbook Volume I; attached is copy of my title, easement, or other demonstration of ownership or control in the land, including any revised plats, a tercorded in the Public Records. I request that the permit(s) be modified to reflect that I agree to be the new permitter By so doing, I acknowledge that I have examined the permit terms, conditions, and drawings, and agree to accept a rights and obligations as permittee, including agreeing to be liable for compliance with all of the permit terms are conditions and to be liable for any corrective actions required as a result of any violations of the permit after approve of this modification by the Permitting Agency. Also attached are copies of any recorded restrictive covenants, article of incorporation, and certificate of incorporation that may have been changed as a result of my assuming ownership control of the lands. As necessary, I agree to furnish the Agency with demonstration that I have the ability to provit for the operation and maintenance of the system for the duration of the permit in accordance with subsection 12.3 Applicant's Handbook Volume I.  Name of Proposed Permittee:  Mailing Address:  City: State: Zip:  Telephone: E-mail:  Signature of Proposed Permittee  Date:  Name and Title  Enclosures:  Ocpy of title, easement, or other demonstration of ownership or control in the land, as recorded in the Public Records Copy of current plat(s) (if any), as recorded in the Public Records  Ocpy of current recorded restrictive covenants and articles of incorporation (if any)	Permitted Project:	Proposed Project Name (if o	different):	
through the sale or other legal transfer of the land. By signing below, I hereby certify that I have sufficient real proper interest or control in the land in accordance with subsection 4.2.3(d) of Applicant's Handbook Volume I; attached is copy of my title, easement, or other demonstration of ownership or control in the land, including any revised plats, a recorded in the Public Records. I request that the permit(s) be modified to reflect that I agree to be the new permitters of ooing, I acknowledge that I have examined the permit terms, conditions, and drawings, and agree to accept a rights and obligations as permittee, including agreeing to be liable for compliance with all of the permit terms are conditions and to be liable for any corrective actions required as a result of any violations of the permit after approved this modification by the Permitting Agency. Also attached are copies of any recorded restrictive covenants, article incorporation, and certificate of incorporation that may have been changed as a result of my assuming ownership control of the lands. As necessary, I agree to furnish the Agency with demonstration that I have the ability to provide the operation and maintenance of the system for the duration of the permit in accordance with subsection 12.3 Applicant's Handbook Volume I.  Name of Proposed Permittee:  Mailing Address:  City: State: Zip:  Telephone: E-mail:  Signature of Proposed Permittee  Date:  Name and Title  Enclosures:  Ocopy of title, easement, or other demonstration of ownership or control in the land, as recorded in the Public Records Copy of current plat(s) (if any), as recorded in the Public Records  Ocopy of current recorded restrictive covenants and articles of incorporation (if any)	Phase of Project (if applicable):			
Mailing Address:  City: State: Zip:  Telephone: E-mail:  Signature of Proposed Permittee Date:  Name and Title  Enclosures:  Copy of title, easement, or other demonstration of ownership or control in the land, as recorded in the Public Records  Copy of current plat(s) (if any), as recorded in the Public Records  Copy of current recorded restrictive covenants and articles of incorporation (if any)	through the sale or other legal trans interest or control in the land in according of my title, easement, or other recorded in the Public Records. I result in the Public Records of the Permitting of incorporation, and certificate of incontrol of the lands. As necessary, for the operation and maintenance of	fer of the land. By signing below, ordance with subsection 4.2.3(d) demonstration of ownership or quest that the permit(s) be modifiave examined the permit terms, including agreeing to be liable corrective actions required as a reg Agency. Also attached are cop corporation that may have been a gree to furnish the Agency with	I hereby certify that I have sufficient real proper of Applicant's Handbook Volume I; attached it control in the land, including any revised plats, fied to reflect that I agree to be the new permitt conditions, and drawings, and agree to accept for compliance with all of the permit terms are esult of any violations of the permit after appropriate of any recorded restrictive covenants, articitic changed as a result of my assuming ownership th demonstration that I have the ability to prov	ert s a ee and vale le
City: State: Zip:  Telephone: E-mail:  Signature of Proposed Permittee Date:  Name and Title  Enclosures:  Copy of title, easement, or other demonstration of ownership or control in the land, as recorded in the Public Records  Copy of current plat(s) (if any), as recorded in the Public Records  Copy of current recorded restrictive covenants and articles of incorporation (if any)	Name of Proposed Permittee:			
Telephone: E-mail:  Signature of Proposed Permittee Date:  Name and Title  Enclosures:  Copy of title, easement, or other demonstration of ownership or control in the land, as recorded in the Public Records  Copy of current plat(s) (if any), as recorded in the Public Records  Copy of current recorded restrictive covenants and articles of incorporation (if any)	Mailing Address:			
Signature of Proposed Permittee  Date:  Name and Title  Enclosures:  Copy of title, easement, or other demonstration of ownership or control in the land, as recorded in the Public Records  Copy of current plat(s) (if any), as recorded in the Public Records  Copy of current recorded restrictive covenants and articles of incorporation (if any)	City:	State:	Zip:	
Name and Title  Enclosures:  Copy of title, easement, or other demonstration of ownership or control in the land, as recorded in the Public Records  Copy of current plat(s) (if any), as recorded in the Public Records  Copy of current recorded restrictive covenants and articles of incorporation (if any)	Telephone:	E-mail:		
Enclosures:  ☐ Copy of title, easement, or other demonstration of ownership or control in the land, as recorded in th Public Records☐ Copy of current plat(s) (if any), as recorded in the Public Records☐ Copy of current plat(s) (if any), as recorded in the Public Records☐ Copy of current recorded restrictive covenants and articles of incorporation (if any)	Signature of Proposed Permittee	9	Date:	_
<ul> <li>□ Copy of title, easement, or other demonstration of ownership or control in the land, as recorded in the Public Records</li> <li>□ Copy of current plat(s) (if any), as recorded in the Public Records</li> <li>□ Copy of current recorded restrictive covenants and articles of incorporation (if any)</li> </ul>	Name and Title			
	☐ Copy of title, easement, or or Public Records☐ Copy of curre☐ Copy of current recorded res	nt plat(s) (if any), as recorded	I in the Public Records	∶h€



Permit No(s):









Acres to be Transferred:



## OPERATION AND MAINTENANCE INSPECTION CERTIFICATION

Instructions: Submit this form to the Agency within 30 days of completion of the inspection after any failure of a stormwater management system or deviation from the permit. This form may also be used to document inspections required under Section 12.4 of Applicant's Handbook Volume I, however submittal to the Agency is not required unless requested by the Agency.

Perr	nit No.:	Application No.:	Date Issued:
Iden	tification or	Name of Stormwater Management System	n:
Pha	se of Storm	water Management System (if applicable)	
Insp	ection Date	o:	
Insp	ection resu	lts: (check all that apply)	
	with the p		tivities are functioning in substantial conformance te observation of the system conducted by me or view of as-built plans.
	The follow needed):	ving maintenance was conducted since	the last inspection (attach additional pages if
	this su substant bring the approp (a) T (b) T (c) In	rface water management system and the ntial conformance with the permit. I am aware system into substantial compliance wriate, I have informed the owner of the following the system does not appear to be function that maintenance or repair is required to be maintenance or repair measures are not a	ng properly;
		owing components of the system do not ap f needed):	pear to be functioning properly (attach additional
	permitted	system shall require a written request	are not in substantial conformance with the to modify the permit in accordance with the ication request is not approved by the agency







to enforcement action under Sections 373.119, .129, .136, and .430, F.S.



below, the components of the system that are not in conformance with the permit are subject





Name of Inspector:	Florida Registra	ation Number:				
Company Name:						
Mailing Address:						
City:	State:	Zip:				
Phone:	Email:					
Signature of Inapactory		Data				
Signature of Inspector:		Date:				
Report Reviewed by Permittee:						
Name of Permittee:						
Signature of Permittee:		Date:				
Title (if any):						