3120210040607 RECORDED IN THE PUBLIC RECORDS OF JEFFREY R SMITH, CLERK OF COURT INDIAN RIVER COUNTY FL BK: 3429 PG: 2095 Page 1 of 13 6/4/2021 2:14 PM D DOCTAX PD \$0.70

This instrument prepared by and return to: Bruce Barkett Collins Brown Barkett, Chartered 756 Beachland Boulevard Vero Beach, FL 32963

RIGHT-OF-WAY DEED

THIS RIGHT-OF-WAY DEED, executed this <u>19</u>^{tb} day of, <u>May</u> 2021, by Ryall Development Group, LLC, Grantor, whose mailing address is PO Box 1779, Vero Beach, FL 32961-1779, to Indian River County, Florida, a political subdivision of the State of Florida, Grantee, whose address is 1801 27th Street, Vero Beach, FL 32960.

WITNESSETH, that the Grantor, for and in consideration of the sum of One Dollar (\$1.00), in hand paid by the said Grantee, the receipt whereof is hereby acknowledged, and other good and valuable consideration, does hereby convey unto the Grantee, its successors and assigns forever, all the right, title, interest, claim and demand which Grantor has in and to the following described parcels of land, situate, lying and being in the County of Indian River, State of Florida, for right-of-way, to-wit:

SEE EXHIBITS "A", "B", "C", "D", "E", and "F" ATTACHED HERETO AND MADE A PART HEREOF.

IN WITNESS WHEREOF, Grantor has signed and sealed their presents the day and year first above written.

WITNESSE Print/name:

RYALL DEVELOPMENT GROUP, LLC A FLORIDA LIMITED LIABILITY COMPANY

Bv: Print name: Title: Mana

STATE OF FLORIDA COUNTY OF INDIAN RIVER

(Notary Seal)



Printed Name

Notary Public My Commission Expires: 7312

OVED AS TO FORM

WILLIAM K. DEBRAAL DEPUTY COUNTY ATTORNEY

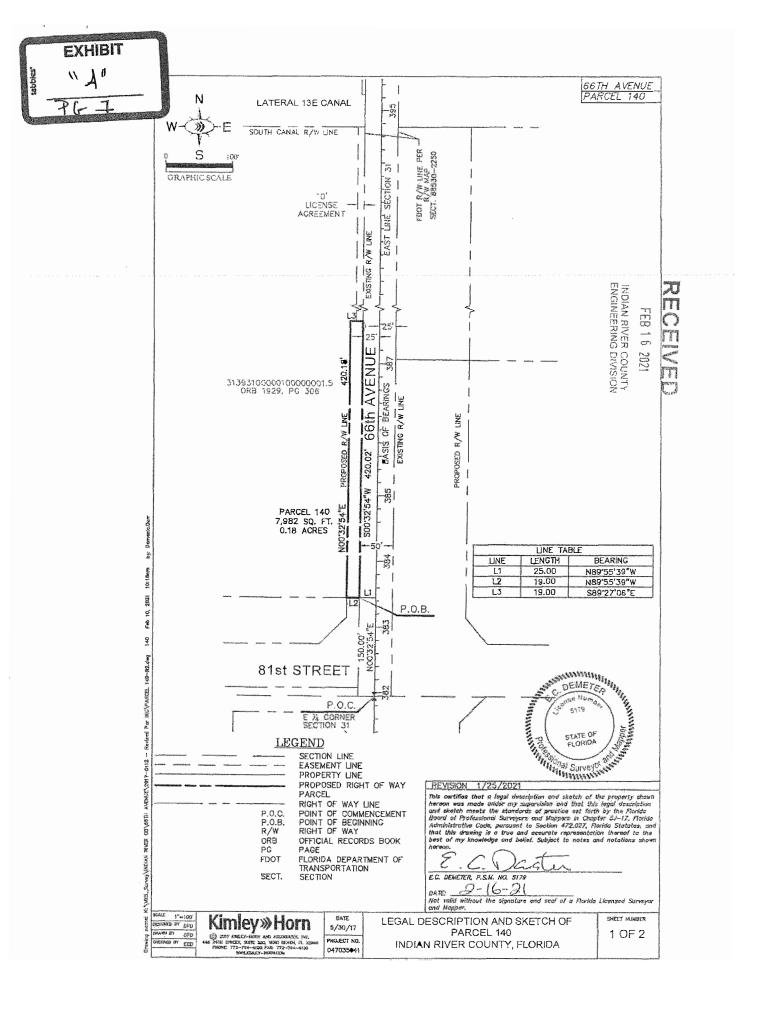


EXHIBIT ison U L II PG-2		66TH AVENUE PARCEL 140	
Derectodur	LEGAL DESCRIPTION RIGHT OF WAY PARCEL ALL THAT CERTAIN PIECE, PARCEL OR TRACT OF LAND SITUATE, LYING AND BEING A PORTION OF SECTION 31, TOWNSHIP 31 SDUTH, RANGE 39 EAST, INDIAN RIVER COUNTY, FLORIDA; SAID LANDS BEING MORE PARTICULARLY DESCRIPED AS FOLLOWS, TO WIT; COMMENCING FOR REFERENCE AT THE EAST & CORNER OF SAID SECTION 31; THENCE, BEARING NORTH 00'32'54" EAST, ALONG THE EAST LINE OF SAID SECTION 31, A DISTANCE OF 150.00 FEET TO A POINT; THENCE, LEAVING SAID EAST LINE, BEARING NORTH 89'55'39" WEST, A DISTANCE OF 25.00 FEET TO A POINT ON THE ENSTING WEST RIGHT OF WAY LINE OF 65T AVENUE AND THE POINT OF BEGINNING OF THE HEREIN DESCRIBED PARCEL; THENCE, LEAVING SAID RIGHT OF WAY LINE, BEARING NORTH 89'55'39" WEST, A DISTANCE OF 19.00 FEET TO A POINT; THENCE, LEAVING SAID RIGHT OF WAY LINE, BEARING NORTH 89'55'39" WEST, A DISTANCE OF 19.00 FEET TO A POINT; THENCE, BEARING NORTH 00'32'54" EAST, A DISTANCE OF 420.16 FEET TO A POINT; THENCE, BEARING SOUTH 89'27'06" EAST, A DISTANCE OF 19.00 FEET TO A POINT; THENCE, BEARING SOUTH 89'27'06" EAST, A DISTANCE OF 19.00 FEET TO A POINT; THENCE, BEARING SOUTH 89'27'06" EAST, A DISTANCE OF 19.00 FEET TO A POINT; THENCE, BEARING SOUTH 89'27'06" EAST, A DISTANCE OF 19.00 FEET TO A POINT; THENCE, BEARING SOUTH 89'27'06" EAST, A DISTANCE OF 19.00 FEET TO A POINT; THENCE, BEARING SOUTH 89'27'06" EAST, A DISTANCE OF 19.00 FEET TO A POINT ON THE EXISTING WEST RIGHT OF WAY OF 66th AVENUE; THENCE, BEARING SOUTH 89'27'06" EAST, ALONG SAID EXISTING RIGHT OF WAY LINE, A DISTANCE OF 420.02 FEET TO THE POINT OF BEGINNING. THE ABOVE DESCRIBED PREMISES CONTAIN AN AREA OF 7,982 SOUARE FEET OR 0.18 ACRES, MORE OR LESS. SUBJECT TO ALL EASEMENTS, CONDITIONS AND RESTRICTIONS AS CONTAINED WITHIN THE CHAIN OF TITLE.	- Fi	
K VARTJArroy VIIRIAM RACK ONVERTI ANDUCT ZOITZ - Radiad Par 1607/2022/6, 140-122 449, 140 (2) Fab 16, 2001. 10:16am by	SURVEYORS NOTES 1) THIS IS A SKETCH OF LEGAL DESCRIPTION ONLY, NOT A BOUNDARY RETRACEMENT SURVEY. 2) THE BEARING BASE FOR THIS SURVEY, IS THE EAST LINE OF SECTION 31. S LINE BEARS NORTH 00/32/54" EAST. 3) THE SCALE OF THIS DRAWING MAY HAVE BEEN DISTORTED DURING REPRODUCTION PROCESSES. 4) THIS LEGAL DESCRIPTION AND SKETCH IS BASED ON THE PRELIMINARY RIGI OF WAY MAP FOR SETH AVENUE PREPARED BY BURDETTE AND ASSOCIATES, DA 10-10-06, AS DIRECTED BY INDIAN RIVER COUNTY, FLORIDA.	HT TED	
E DOWNER R. CED	C and select and an analysis and analysis analysis and analysis and analysis and analysis and an	sheet miniser 2 OF 2	




EXHIBIT UBU PG-Z	<u></u>		66TH AVENUE PARCEL 139	
	LEGAL DESCRIPTION RIGHT OF WAY PARCEL			
	RIVER COUNTY, FLORIDA; SA FOLLOWS, TO WIT;	PARCEL OR TRACT OF LAND SITUATE, LYING AND ON 32, TOWNSHIP 3: SOUTH, RANGE 39 EAST, INDIAN AND LANDS BEING MORE PARTICULARLY DESCRIBED AS DE AT THE NORTHWEST CORNER OF SAID SECTION 32		
	THENCE, BEARING SOUTH OU SECTION 32, A DISTANCE O	0'32'54" WEST, ALONG THE WEST LINE OF SAID F 998.93 FEET TO A POINT; T LINE, BEARING SOUTH 89'27'05" EAST, A DISTANCE YT OF BEGINNING OF THE HEREIN DESCRIBED PARCEL		
	THENCE, BEARING NORTH O POINT;	0'32'54" EAST. A DISTANCE OF 700.37 FEET TO A		
	NORTHERLY ALONG THE ART	INNING OF A CURVE CONCAVE WESTERLY HAVING A A CENTRAL ANGLE OF 04'32'30", A CHORD BEARING A CHORD DISTANCE OF 169.51 FEET, THENCE C OF SAID CURVE, A DISTANCE OF 169.55 FEET; INNING OF A REVERSE CURVE CONCAVE EASTERLY I FEET, A CENTRAL ANGLE OF 61'3'547", A CHORD I FEET, A CHORD DISTANCE OF 40.76 FEET, THENCI		
e burr	NOR THEASTERLY ALONG THE TO A POINT; SAID POINT BEING THE BEG	NNING OF A REVERSE CURVE CONCAVE		
tom by Demon	39.42 FEET, THENCE NORTH DISTANCE OF 39.54 FEET T			
6 16, 2021 16:24an		INNING OF A REVERSE CURVE CONCAVE RABLYS OF 80.00 FEET, A CENTRAL ANGLE OF IS OF NORTH 433230° EAST, A CHORD DISTANCE OF ASTERLY ALONG THE ARC OF SAID CURVE, A A POINT; D'32'54" WEST, A DISTANCE OF 935.35 FEET TO A	-	
제 138 (전) 구성	THENCE, BEARING NORTH 89 POINT OF BEGINNING.	9'31'43" WEST, A DISTANCE OF 44.00 FEET TO THE FEET OR 0.94 ACRES, MORE OR LESS, SUBJECT TO S AND RESTRICTIONS AS CONTAINED WITHIN THE		
9-72N651	CHAIN OF TITLE.	A AND REDIRIVITIONS AS WATCHINES WITHIN THE		
Rodred Per Rich				
- They are and a second and a second and a second a secon	1) THIS IS A SKETCH OF RETRACEMENT SURVEY. 2) THE BEARING BASE FO	SURVEYORS NOTES LEGAL DESCRIPTION ONLY, NOT A BOUNDARY OR THIS SURVEY, IS THE WEST LINE OF SECTION 32.	SAID	
an histor and	REPRODUCTION PROCESSES. 4) THIS LEGAL DESCRIPTI	RAWING MAY HAVE BEEN DISTORTED DURING ON AND SKETCH IS BASED ON THE PRELIMINARY RIGI	۲۲	
and the second	OF WAY MAP FOR GETH AV	ÆNUE PREPARED BY BURDETTE AND ASSOCIATES, DA Y INDIAN RIVER COUNTY, FLORIDA.	TEO	
2 Source 1, marked at 1980.	Kimley»Horn	PARCEL 139	SHEET MUNDER 2 OF 2	
E SHATAND RA ECD	448 YANA STRET, BUTE 200, VOID BLOCK IL 12000 PROJECT HO PROVE 772-794-4100 XXE 772-794-4130 C4703504			

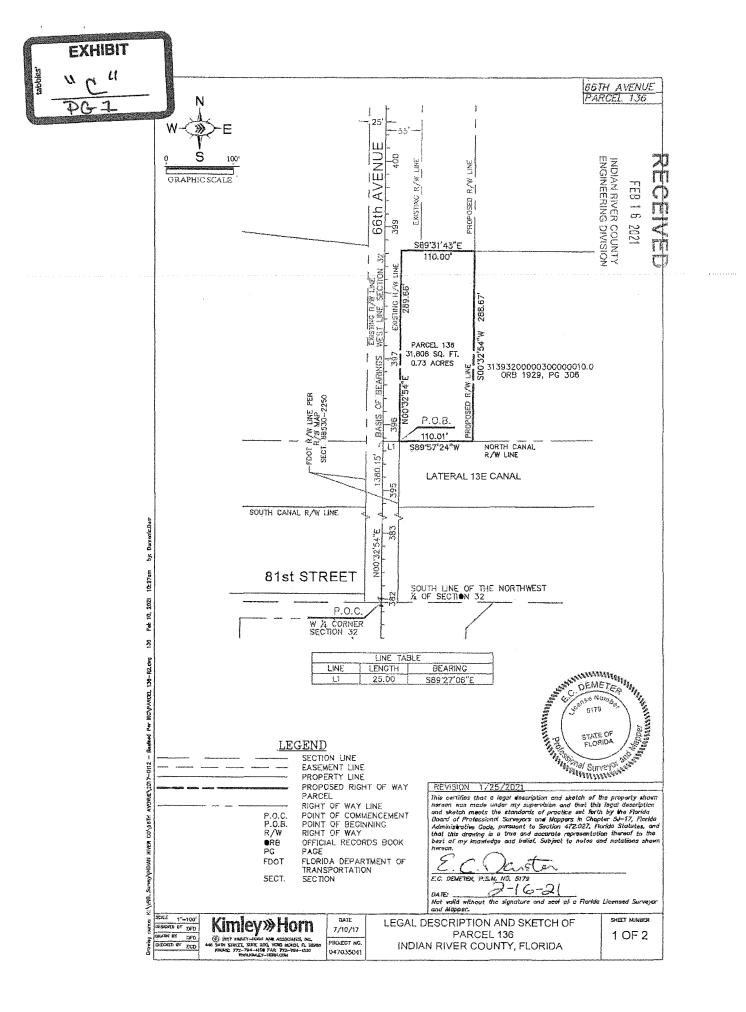
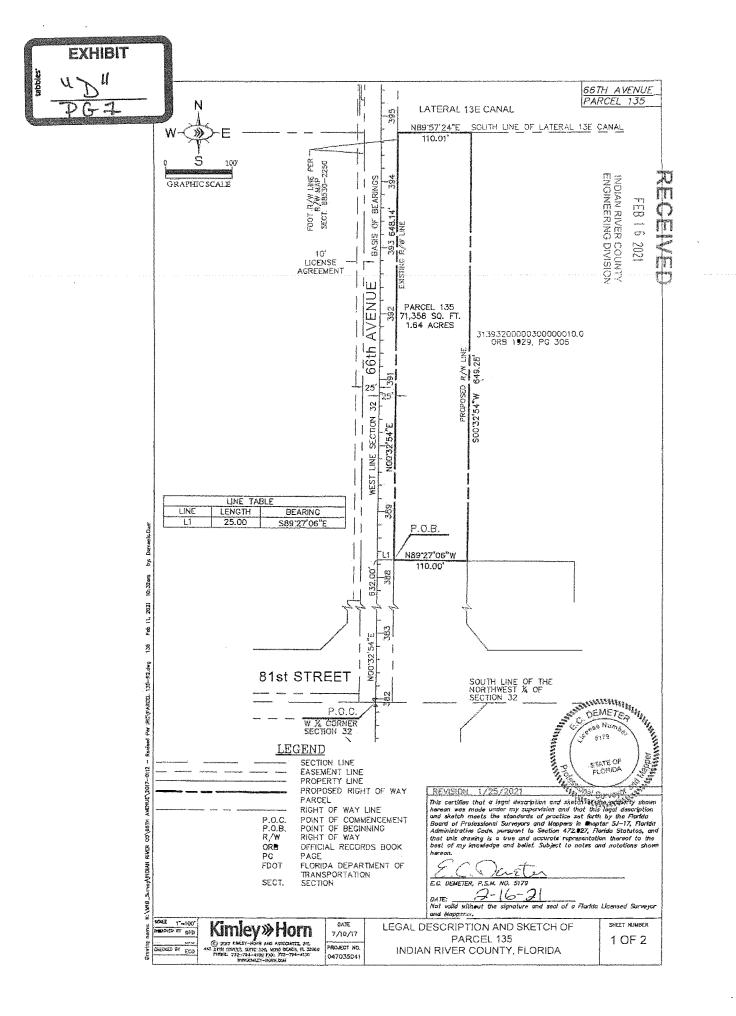
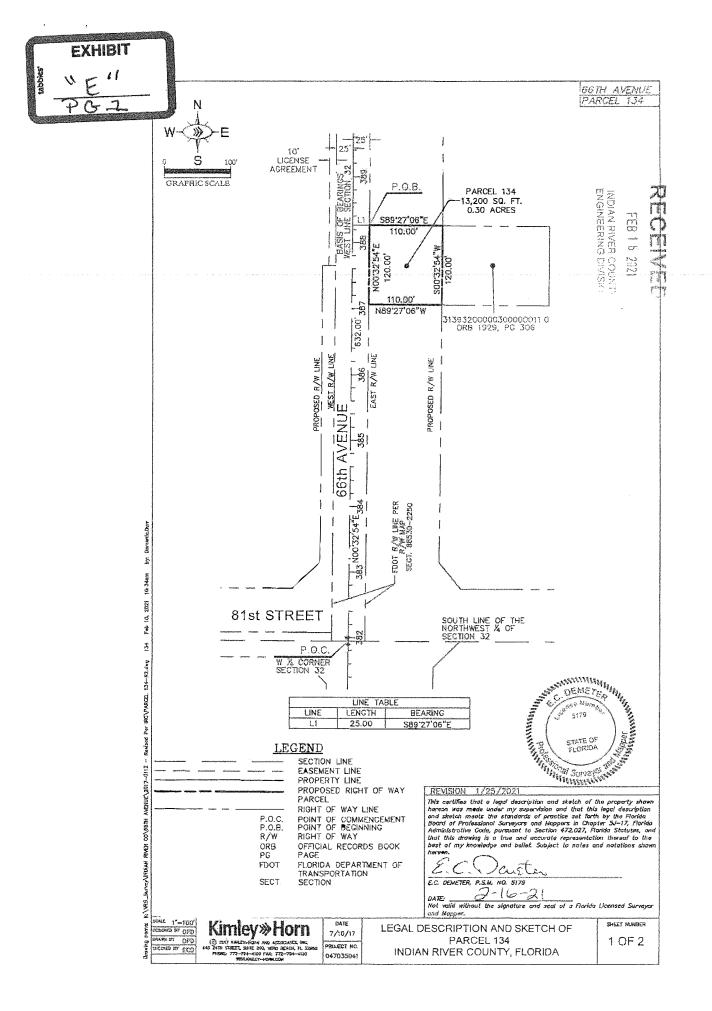


EXHIBIT NC 11 PG-2			667H AVENUE PARCEL 136
	FOLLOWS, TO WIT; COMMENCING FOR REFERENC THENCE, BEARING NORTH DI SECTION 32, A DISTANCE O THENCE, LEAVING SAID WES OF 25.00 FEET TO THE EAS POINT OF BEGINNING OF TH THENCE, BEARING NORTH OI DISTANCE OF 289.66 FEET THENCE, LEAVING SAID RIGH DISTANCE OF 110.00 FEET T THENCE, BEARING SOUTH ON POINT ON THE NORTH RIGHT	PARCEL OR TRACT OF LAND SITULATE, LYING AND CON 32, TOWNSHIP 31 SOUTH, RANGE 39 EAST, INDIA AND LANDS BEING MORE PARTICULARLY DESCRIBED AN CE AT THE WEST 1/2 CORNER OF SAID SECTION 32; D'32'54" EAST, ALONG THE WEST LINE OF SAID F 1,380.15 FEET TO A POINT: T LINE, BEARING SOUTH 89'27'06" EAST, A DISTANCI 57 RIGHT OF WAY LINE OF SAID RIGHT OF WAY LINE, A TO A POINT; AT OF WAY LINE, BEARING SOUTH 89'31'43" EAST. A TO A POINT; A POINT; D'32'54" WEST, A DISTANCE OF 288.67 FEET TO A TO FWAY LINE OF LATERAL 13E CANAL; B'57'24" WEST, ALONG SAID RIGHT OF WAY LINE, A TO FWAY LINE OF LATERAL 13E CANAL;	
파 IRC/PARCEL 138-R2.484 138 (2) Feb 14, 2021 19:27am 원소 DomentuOur	OR 0.73 ACRES, MORE OR	MISES CONTAIN AN AREA OF 31,808 SQUARE FEET LESS, SUBJECT TO ALL EASEMENTS, CONDITIONS AND D WITHIN THE CHAIN OF TITLE.	
אין אנאראיאין אנאנא אנענג סטיענען אנאראינערעטעראנון א אנאראין איז און אנאראין א	 THIS IS A SKETCH OF RETRACEMENT SURVEY. THE BEARING BASE FO LINE BEARS NORTH 00/32/5 THE SCALE OF THIS D REPRODUCTION PROCESSES. THIS LEGAL DESCRIPTI OF WAY MAP FOR 66TH AV 	RAWING MAY HAVE BEEN DISTORTED DURING	нт
BALK T	OFD (6) may suffravelate the emission of	INDIAN RIVER COUNTY FLORIDA	SHEET MUMBER 2 OF 2

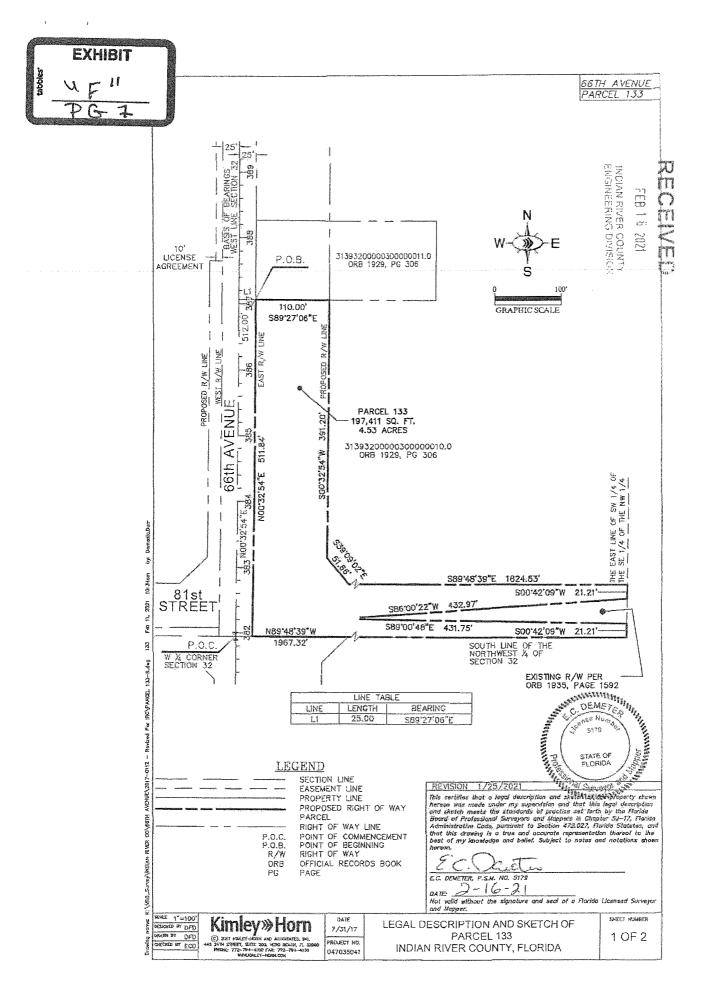


۰ ٤	2000-00-0	
EXHIBIT		
"The population		
		BOTH AVENUE
L LE L		
	LEGAL DESCRIPTION RIGHT OF WAY PARCEL	
	ALL THAT CERTAIN PIECE, PARCEL OR TRACT OF LAND SITUATE, LYIN BEING A PORTION OF SECTION 32, TOWNSHIP 31 SOUTH, RANGE 39 E RIVER COUNTY, FLORIDA; SAID LANDS BEING MORE PARTICULARLY DE: FOLLOWS, TO WIT;	IG AND AST, INDIAN SCRIBED AS
	commencing for reference at the west $m{\lambda}$ corner of said sec	TION 32;
	THENCE, BEARING NORTH CO'32'54" EAST, ALONG THE WEST LINE OF SECTION 32, A DISTANCE OF 632.00 FEET TO A POINT:	SAID
	THENCE, LEAVING SAID WEST LINE, BEARING SOUTH 89'27'06" EAST, A OF 25.00 FEET TO THE EAST RIGHT OF WAY LINE OF SETH AVENUE & POINT OF BEGINNING OF THE HEREIN DESCRIBED PARCEL;	A DISTANCE IND THE
	THENCE, BEARING NORTH 00'32'54" EAST ALONG SAID EAST RIGHT DI A DISTANCE OF 648.14 FEET TO A POINT ON THE SOUTH LINE OF LA CANAL;	
	THENCE, BEARING NORTH B3'57'24" EAST ALONG THE SOUTH LINE OF ISE CANAL A DISTANCE OF 110.01 FEET TO A POINT;	LATERAL
	THENCE, BEARING SOUTH 00'32'54" WEST, A DISTANCE OF 649.28 FE	ET TO A
	POINT; THENCE, BEARING NORTH 89"27'06" WEST, A DISTANCE OF 110.00 FEI POINT OF BEGINNING.	ET TO THE
ърия	THE AGOVE DESCRIBED PREMISES CONTAIN AN AREA OF 71.358 SOUR OR 1.64 ACRES, MORE OR LESS, SUBJECT TO ALL EASEMENTS, CONDI RESTRICTIONS AS CONTAINED WITHIN THE CHAIN OF TITLE.	ARE FEET
Септист	RESTRICTIONS AS CONTAINED WITHIN THE CHAIN OF THE.	TIONS AND
र्भव भ		
1. 10,550 m.		
11. 1502 II		
91 (1)		
2 2 2 2		
1 EOM		
ere.25261. ±054.e4/c34 ≈F teedwa		
-0112 +	<u>SURVEYORS NOTES</u> 1) THIS IS A SKETCH OF LEGAL DESCRIPTION ONLY, NOT A BOUND.	ARY
44E/2017	RETRACEMENT SURVEY. 2) THE BEARING BASE FOR THIS SURVEY, IS THE WEST LINE OF SE	
oo,tern Avenue,2017-012	LINE BEARS NORTH 00:32'54" EAST. 3) THE SCALE OF THIS DRAWING MAY HAVE BEEN DISTORTED DURIN	
य प्रस २०१७	REPRODUCTION PROCESSES. 4) THIS LEGAL DESCRIPTION AND SKETCH IS BASED ON THE PRELIA	MINARY RIGHT
AR 2013	OF WAY MAP FOR 66TH AVENUE PREPARED BY BURDETTE AND ASSO 10-10-06, AS DIRECTED BY INDIAN RIVER COUNTY, FLORIDA.	CIATES, DATED
12 Avenue		
k ven.	AE N/A FET A DATE	
12 Honte	KIMIE HOTT	ETCH OF 2 OF 2
	CONDUCT OF EXT 446 SHI STRET, SHIT, SOL BOO BLOCK, R. 13900 PROJECT NO. INDIAN INCLU INCLU	



EVLIDIT		
EXHIBIT		
A F II		S6TH AVENUE PARCEL 134
<u>YGZ</u>		
· · · · · · · · · · · · · · · · · · ·	LEGAL DESCRIPTION RIGHT OF WAY PARCEL	
	ALL THAT CERTAIN PIECE, PARCEL OR TRACT OF LAND SITUATE, LYING AND BEING & PORTION OF SECTION 32, TOWNSHIP 31 SOUTH, RANCE 39 EAST, INDIAN RIVER COUNTY, FLORIDA; SAID LANDS BEING MORE PARTICULARLY DESCRIBED AS FOLLOWS, TO WIT;	
	COMMENCING FOR REFERENCE AT THE WEST ¼ CORNER OF SAID SECTION 32; THENCE, BEARING NORTH 00'32'54" EAST, ALONG THE WEST LINE OF SAID	
	SECTION 32, A DISTANCE OF 632.00 FEET TO A POINT:	
	THENCE, LEAVING SAID WEST LINE, BEARING SOUTH 89'27'06" EAST, A DISTANCE OF 25.00 FEET TO A POINT ON THE EAST RIGHT OF MAY OF 66th AVENUE, BEING THE POINT OF BEGINNING OF THE HEREIN DESCRIBED PARCEL;	
	THENCE, CONTINUE SOUTH 89'27'05" EAST, A DISTANCE OF 110.00 FEET TO A POINT; THENCE, BEARING SOUTH DU'32'54" WEST, A DISTANCE OF 120.00 FEET TO A	
	POINT; THENCE, BEARING NORTH 8927'06" WEST, A DISTANCE OF 110.00 FEET TO A POINT ON SAID RIGHT OF WAY LINE OF 66th AVENUE.	
	POINT ON SAID RIGHT OF WAY LINE OF 56th AVENUE. THENCE, BEARING NORTH 00'32'54" EAST ALONG SAID EAST RIGHT OF WAY LINE, A DISTANCE OF 120.00 FEET TO THE POINT OF BEGINNING.	
La contra c	THE ABOVE DESCRIBED PREMISES CONTAIN AN AREA OF 13,200 SQUARE FEET OR 0,30 ACRES, MORE OR LESS, SUBJECT TO ALL EASEMENTS, CONDITIONS AND RESTRICTIONS AS CONTAINED WITHIN THE CHAIN OF TILLE.	
Damaric.Co	RESTRICTIONS AS CONTAINED WITHIN THE CHAIN OF TITLE.	
54 W9		
met; 101 [<u>10</u> 2		
Fab 10, 2		
(C) 14		
and 18:0 Parts 1. 18:4-10:19		
- BC(24		
Reided Par		
1	<u>SURVEYORS NOTES</u>	
Averue: Vol 7- of 12	RETRACEMENT SURVEY. 2) THE BEARING BASE FOR THIS SURVEY, IS THE WEST LINE OF SECTION 32. S. LINE BEARS NORTH 00'32'54" EAST.	AID
солети ди	UNE BEAKS NUMER US 32 54 EAST. 3) THE SCALE OF THIS DRAWING MAY HAVE BEEN DISTORTED DURING REPRODUCTION PROCESSES.	
King the second s	4) THIS LEGAL DESCRIPTION AND SKETCH IS BASED ON THE PRELIMINARY RIGHT OF WAY MAP FOR 66TH AVENUE PREPARED BY BURDETTE AND ASSOCIATES, DATI 10-10-06, AS DIRECTED BY INDIAN RIVER COUNTY, FLORIDA.	
A NEED THE PARTY AND A NEED		
E CONTRACT N /A	Kimley Horn 7/10/17 LEGAL DESCRIPTION AND SKETCH OF	SHEET SUMMER
E STRONG BY EXCL.	TOT JUSTIC-HAIN AND ASSOCIATE HE 4 STRT STREET, SUIT 200, WOD DEALH, T. 32000 NORE 77-79-41-050 FW. 77-79-41-050 NHARE STL-19-100 FW. 77-79-41-050	2 OF 2

.



E" -			ARCEL 133
22			
· · · ² · · · · · · · · · · · · · · · · · · ·	LEGAL DESCRIPTION RIGHT OF WAY PARCEL		
	ALL THAT CERTAIN PIECE, BEING A PORTION OF SECT RIVER COUNTY, FLORIDA; S FOLLOWS, TO WIT;	PARCEL OR TRACT OF LAND SITUATE, LYING AND ION 32, TOWNSHIP 31 SOUTH, RANGE 39 EAST, INDIAN IAID LANDS BEING MORE PARTICULARLY DESCRIBED AS	
		CE AT THE WEST & CORNER OF SAID SECTION 32:	
		10:32'54" EAST, ALONG THE WEST LINE OF SAID OF 512.00 FEET TO A POINT;	
	OF 25.00 FEET TO A POIN	ST LINE, BEARING SOUTH 89'27'06" EAST, A DISTANCE T ON THE EAST RIGHT OF WAY LINE OF 66th AVENUE ING OF THE HEREIN DESCRIBED PARCEL;	
	THENCE, CONTINUE SOUTH POINT;	89'27'06" EAST, A DISTANCE OF 110.00 FEET TO A	
	THENCE, BEARING SOUTH C POINT;	0'32'54" WEST, A DISTANCE OF 391.20 FEET TO A	
	THENCE. BEARING SOUTH 3 POINT;	9'09'02" EAST, A DISTANCE OF 51.66 FEET TO A	
	THENCE, BEARING SOUTH E EAST LINE OF THE SOUTHY 1/4 OF SAID SECTION 32;	93'48'39" EAST, A DISTANCE OF 1824.53 FEET TO THE REST 1/4 OF THE SOUTHEAST 1/4 OF THE NORTHWEST	
cover.	THENCE, BEARING SOUTH C POINT;	00"42'09" WEST, A DISTANCE OF 21.21 FEET TO A	
် ပီထာရဂါလောက္	THENCE, BEARING SOUTH E POINT;	6'00'22" WEST, A DISTANCE OF 432.97 FEET TO A	
the second s	THENCE, BEARING SOUTH E POINT;	19'00'48" EAST, A DISTANCE OF 431.75 FEET TO A	
2025 10.34em	THENCE, BEARING SOUTH C POINT ON THE SOUTH LINE	0'42'09" WEST, A DISTANCE OF 21.21 FEET TO A OF THE NORTHWEST 1/4 OF SAID SECTION 32;	
रू भ कुम्		19°48'39" WEST, ALONG SAID SOUTH LINE, A DISTANCE INT ON THE EAST RIGHT OF WAY LINE OF 66th	
15. (2)	THENCE, BEARING NORTH C POINT OF BEGINNING.	0032'54" EAST, A DISTANCE OF 511.84 FEET TO THE	
Revised For ML PARTIEL 133-Robo	THE ABOVE DESCRIBED PR OR 4.53 ACRES, MORE OR RESTRICTIONS AS CONTAINE	EMISES CONTAIN AN AREA OF 197,411 SQUARE FEET LESS. SUBJECT TO ALL EASEMENTS, CONDITIONS AND D WITHIN THE CHAIN OF TITLE.	
TELEVIS			
2 2 2			
1		SURVEYORS NOTES	
2;10		LEGAL DESCRIPTION ONLY, NOT A BOUNDARY	
www.ec/o		OR THIS SURVEY, IS THE WEST LINE OF SECTION 32. SAI 54" EAST.	D
У НЦфруго		DRAWING MAY HAVE BEEN DISTORTED DURING	
RYER 25	4) THIS LEGAL DESCRIPT OF WAY MAP FOR 66TH A	TON AND SKETCH IS BASED ON THE PRELIMINARY RIGHT VENUE PREPARED BY BURDETTE AND ASSOCIATES, DATED)
1.446_&a-a-VI66.041 8763 557/\$914 AX7646_2017-0112		BY INDIAN RIVER COUNTY, FLORIDA.	
1458-1594 - 44 14			
2 SOME N/A	Vimm ar and Llarm DATE		SHEET NIMBER