Print | Back

Indian River County, Florida Property Appraiser




ParcelID

OwnerName

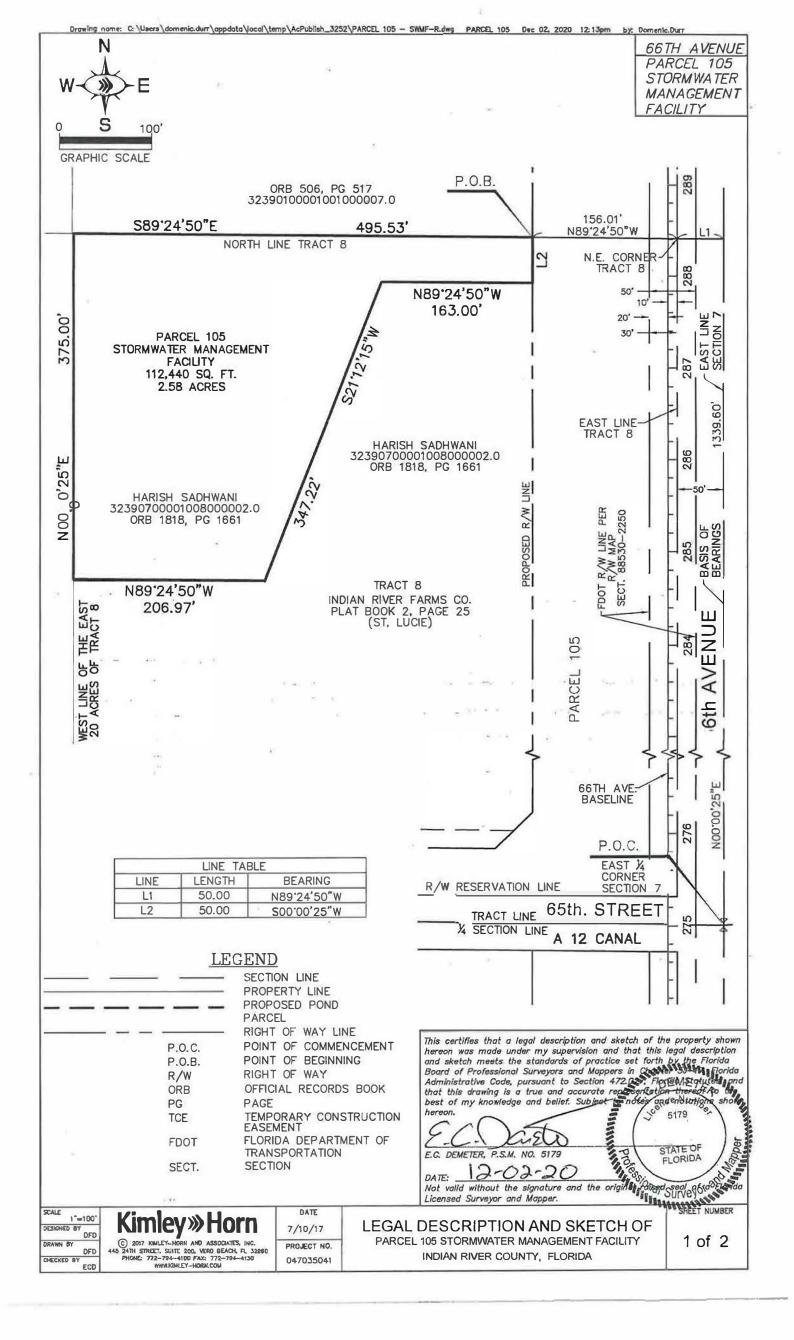
PropertyAddress

32390700001008000002.0 SADHWANI HARISH AND DEEPTI 6600 65TH ST VERO BEACH, FL 32967

Notes



https://indianriverfl-auditor-classic.ddti.net/PrintMap.aspx



STORMWATER MANAGEMENT FACILITY

otoVocol\temp\AcPublish_3252\PARCEL 105 - SHMF-R.dwg PARCEL 105-2 Dac 02, 2020 12:13pm

5.0

by: Domenic.Dur

66TH AVENUE PARCEL 105

STORMWATER MANAGEMENT FACILITY

LEGAL DESCRIPTION

ALL THAT CERTAIN PIECE, PARCEL OR TRACT OF LAND SITUATE, LYING AND BEING A PORTION OF TRACT 8, SECTION 7, TOWNSHIP 32 SOUTH, RANGE 39 EAST, ACCORDING TO THE LAST GENERAL PLAT OF LANDS OF THE INDIAN RIVER FARMS COMPANY AS RECORDED IN PLAT BOOK 2, PAGE 25 OF THE PUBLIC RECORDS OF ST. LUCIE COUNTY, FLORIDA, NOW LYING AND BEING IN INDIAN RIVER COUNTY, FLORIDA; SAID LANDS BEING MORE PARTICULARLY DESCRIBED AS FOLLOWS, TO WIT;

COMMENCING FOR REFERENCE AT THE EAST 1/4 CORNER OF SAID SECTION 7;

THENCE, BEARING NORTH 00'00'25" EAST, ALONG THE EAST LINE OF SAID SECTION 7, A DISTANCE OF 1339.60 FEET TO A POINT;

THENCE, LEAVING SAID EAST LINE, BEARING NORTH 89'24'50" WEST, A DISTANCE OF 50.00 FEET TO THE NORTHEAST CORNER OF SAID TRACT 8;

THENCE, BEARING NORTH 89'24'50" WEST, ALONG THE NORTH LINE OF SAID TRACT 8, A DISTANCE OF 156.01 FEET TO THE POINT AND PLACE OF BEGINNING OF THE HEREIN DESCRIBED PARCEL;

THENCE, LEAVING SAID NORTH LINE, BEARING SOUTH 00'00'25" WEST, A DISTANCE OF 50.00 FEET TO A POINT;

THENCE, BEARING NORTH 89"24'50" WEST, A DISTANCE OF 163.00 FEET TO A POINT;

THENCE, BEARING SOUTH 21"12'15" WEST, A DISTANCE OF 347.22 FEET TO A POINT;

THENCE, BEARING NORTH 89'24'50" WEST, A DISTANCE OF 206.97 FEET TO A POINT ON THE WEST LINE OF THE EAST 20 ACRES OF SAID TRACT 8;

THENCE, BEARING NORTH 00'00'25" EAST, ALONG SAID WEST LINE, A DISTANCE OF 375.00 FEET TO A POINT ON THE AFOREMENTIONED NORTH LINE OF SAID TRACT 8; THENCE, LEAVING SAID WEST LINE, BEARING SOUTH 89'24'50" EAST, ALONG SAID NORTH LINE, A DISTANCE OF 495.53 FEET TO THE POINT OF BEGINNING.

THE ABOVE DESCRIBED PREMISES CONTAIN AN AREA OF 112,440 SQUARE FEET OR 2.58 ACRES, MORE OR LESS. SUBJECT TO ALL EASEMENTS, CONDITIONS AND RESTRICTIONS AS CONTAINED WITHIN THE CHAIN OF TITLE.

SURVEYORS NOTES

1) THIS IS A SKETCH OF LEGAL DESCRIPTION ONLY, NOT A BOUNDARY RETRACEMENT SURVEY.

2) THE BEARING BASE FOR THIS SURVEY, IS THE EAST LINE OF SECTION 7. SAID LINE BEARS NORTH 00'00'25" EAST.

3) THE SCALE OF THIS DRAWING MAY HAVE BEEN DISTORTED DURING REPRODUCTION PROCESSES.

4) THIS LEGAL DESCRIPTION AND SKETCH IS BASED ON THE PRELIMINARY RIGHT OF WAY MAP FOR 66TH AVENUE PREPARED BY BURDETTE AND ASSOCIATES, DATED 10–10–06, AS DIRECTED BY INDIAN RIVER COUNTY, FLORIDA.

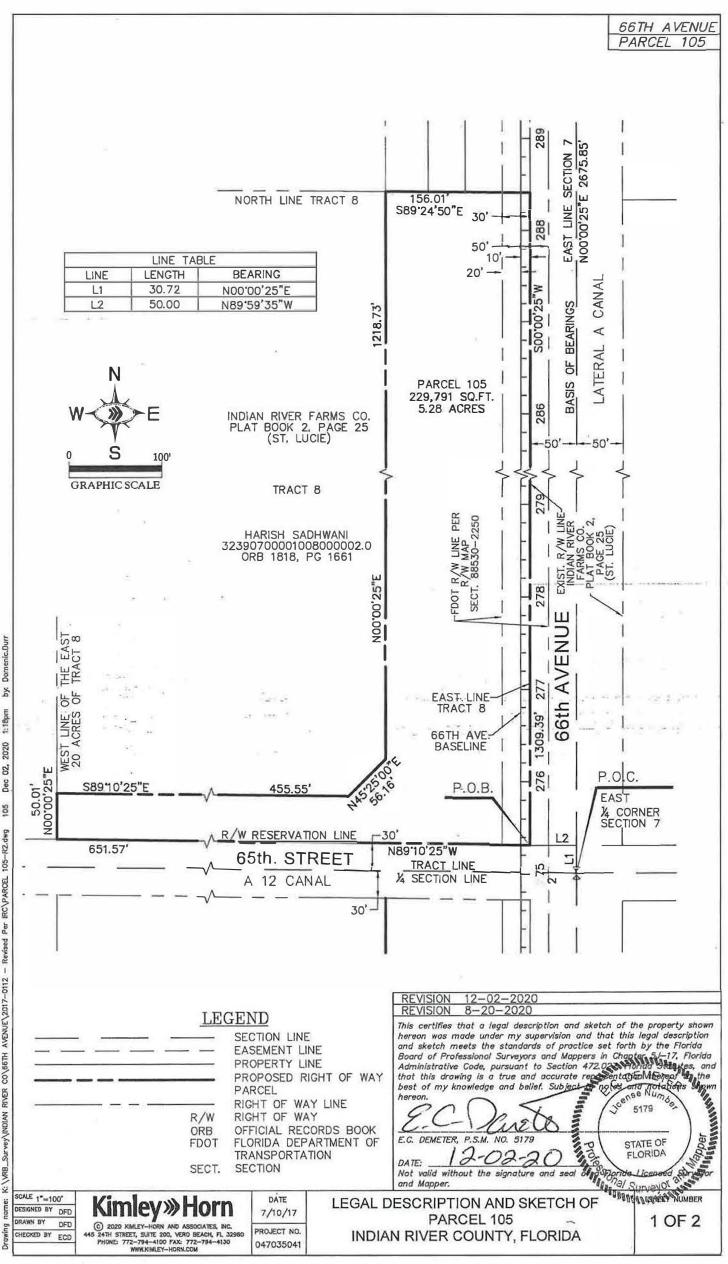
SCALE N/A DESIGNED BY DFD DRAWN BY DFD CHECKED BY

C 2017 KMLEY-HORN AND ASSOCIATES. INC. 445 241H STREET, SUITE 200, VERO BEACH, FL 32360 PHONE: 772-794-4100 FAX: 772-794-4130 WWW.KMLEY-HORN.COM

7/10/17 PROJECT NO. 047035041

DATE

LEGAL DESCRIPTION AND SKETCH OF PARCEL 105 STORMWATER MANAGEMENT FACILITY INDIAN RIVER COUNTY, FLORIDA SHEET NUMBER



żq 1:18pm Dec 02, 2020 105 105-R2.dwg K: \VRB_SUrvey\INDIAN RIVER CO\66TH AVENUE\2017-0112 - Revised Per IRC\PARCEL

LEGAL DESCRIPTION RIGHT OF WAY PARCEL

121

ALL THAT CERTAIN PIECE, PARCEL OR TRACT OF LAND SITUATE, LYING AND BEING A PORTION OF TRACT 8, SECTION 7, TOWNSHIP 32 SOUTH, RANGE 39 EAST, ACCORDING TO THE LAST GENERAL PLAT OF LANDS OF THE INDIAN RIVER FARMS COMPANY AS RECORDED IN PLAT BOOK 2, PAGE 25 OF THE PUBLIC RECORDS OF ST. LUCIE COUNTY, FLORIDA, NOW LYING AND BEING IN INDIAN RIVER COUNTY, FLORIDA; SAID LANDS BEING MORE PARTICULARLY DESCRIBED AS FOLLOWS, TO WIT;

COMMENCING FOR REFERENCE AT THE EAST 1/4 CORNER OF SAID SECTION 7;

THENCE, BEARING NORTH 00.00'25" EAST, ALONG THE EAST LINE OF SAID SECTION 7, A DISTANCE OF 30.72 FEET TO A POINT;

THENCE, LEAVING SAID EAST LINE, BEARING NORTH 89'59'35" WEST, A DISTANCE OF 50.00 FEET TO A POINT ON THE NORTH RIGHT OF WAY LINE OF 65TH STREET AND THE POINT AND PLACE OF BEGINNING OF THE HEREIN DESCRIBED PARCEL;

THENCE, BEARING NORTH 89'10'25'' WEST, ALONG SAID NORTH LINE, A DISTANCE OF 651.57 FEET TO A POINT ON THE WEST LINE OF THE EAST 20 ACRES OF SAID TRACT 8;

THENCE, LEAVING SAID NORTH LINE, BEARING NORTH 00'00'25" EAST, ALONG SAID WEST LINE, A DISTANCE OF 50.01 FEET TO A POINT;

THENCE, LEAVING SAID WEST LINE, BEARING SOUTH $89^{\circ}10'25''$ EAST, A DISTANCE OF 455.55 FEET TO A POINT;

THENCE, BEARING NORTH 45'25'00" EAST, A DISTANCE OF 56.16 FEET TO A"POINT; THENCE, BEARING NORTH 00'00'25" EAST, A DISTANCE OF 1,218.73 FEET TO A POINT ON THE NORTH LINE OF SAID TRACT 8;

THENCE, BEARING SOUTH 89"24'50" EAST, ALONG SAID NORTH LINE, A DISTANCE OF 156.01 FEET TO A POINT ON THE EAST LINE OF SAID TRACT 8;

THENCE, BEARING SOUTH 00'00'25" WEST, ALONG THE EAST LINE OF SAID TRACT 8, A DISTANCE OF 1,309.39 FEET TO THE POINT OF BEGINNING.

THE ABOVE DESCRIBED PREMISES CONTAIN AN AREA OF 229,791 SQUARE FEET OR 5.28 ACRES, MORE OR LESS. SUBJECT TO ALL EASEMENTS, CONDITIONS AND RESTRICTIONS AS CONTAINED WITHIN THE CHAIN OF TITLE.

PROPOSED ACQUISITION PARCEL ACREAGE = 5.28 ACRES PORTION OF THE ACQUISITION PARCEL THAT IS ENCUMBERED BY THE FDOT RIGHT-OF-WAY = 0.90 ACRES

SURVEYORS NOTES

THIS IS A SKETCH OF LEGAL DESCRIPTION ONLY, NOT A BOUNDARY 1) RETRACEMENT SURVEY. 2) THE BEARING BASE FOR THIS SURVEY, IS THE EAST LINE OF SECTION 7. SAID LINE BEARS NORTH 00'00'25" EAST.

3) THE SCALE OF THIS DRAWING MAY HAVE BEEN DISTORTED DURING REPRODUCTION PROCESSES.

DATE

4) THIS LEGAL DESCRIPTION AND SKETCH IS BASED ON THE PRELIMINARY RIGHT OF WAY MAP FOR 66TH AVENUE PREPARED BY BURDETTE AND ASSOCIATES, DATED 10-10-06, AS DIRECTED BY INDIAN RIVER COUNTY, FLORIDA.



LEGAL DESCRIPTION AND SKETCH OF PARCEL 105 INDIAN RIVER COUNTY, FLORIDA

SHEET NUMBER 2 OF 2

66TH AVENUE PARCEL 105