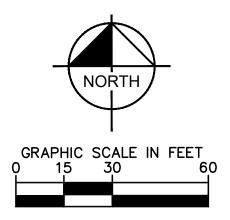


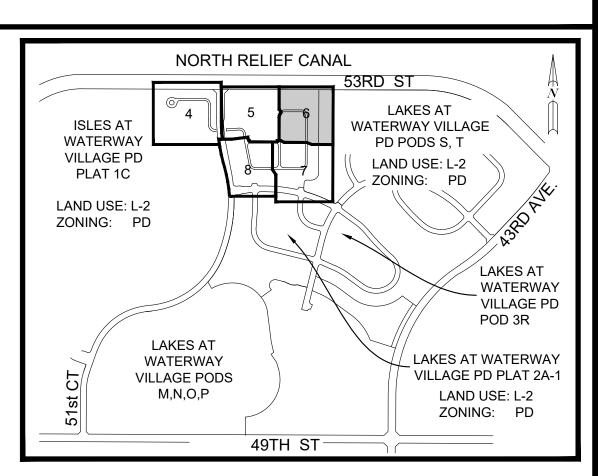
PLAT BOOK

PAGE

CFN

CLERK'S FILE NUMBER





KEY MAP N.T.S.

ABBREVIATIONS

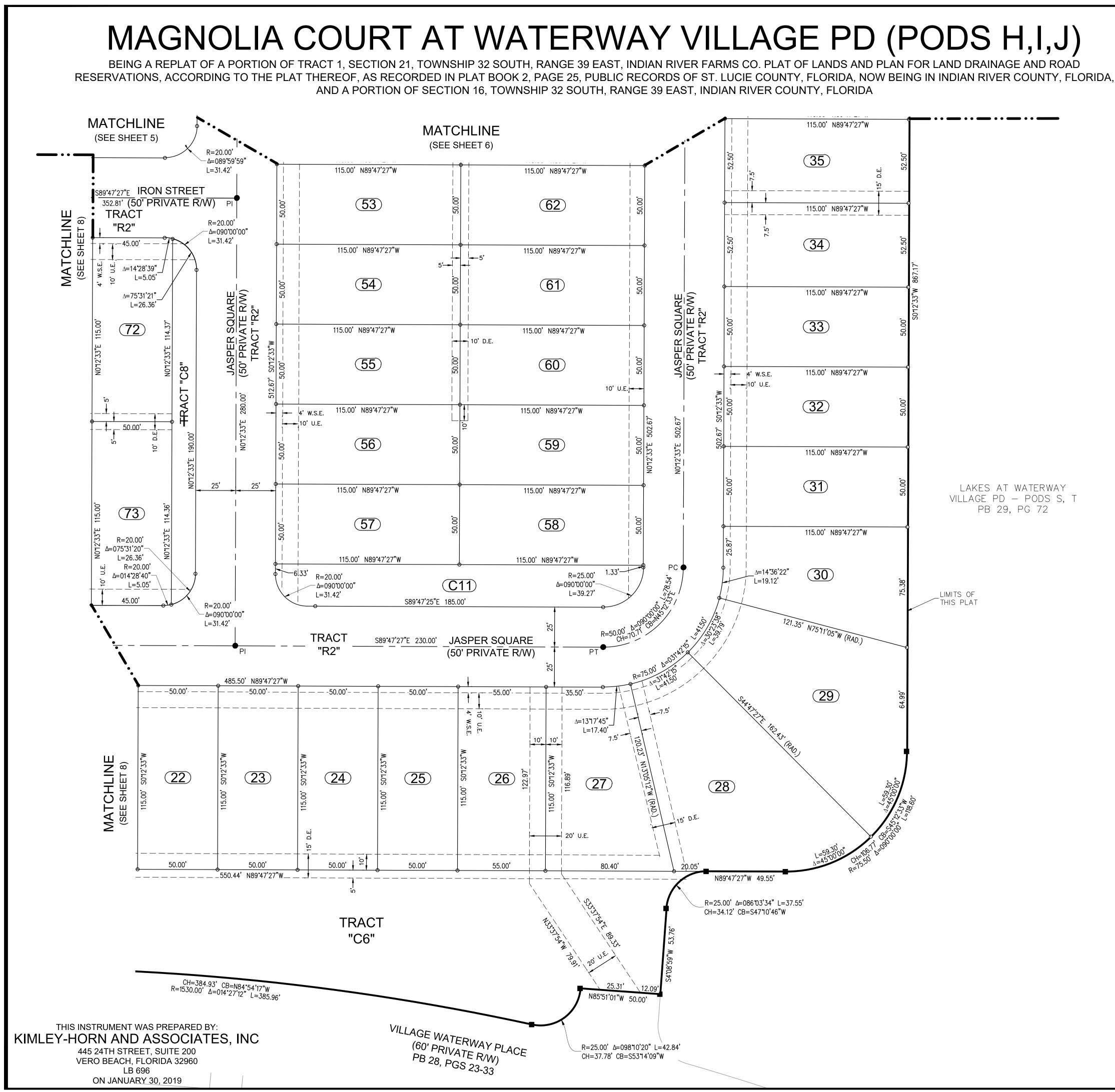
Δ	DELTA (CENTRAL ANGLE)
CB	CHORD BEARING
CCR	CERTIFIED CORNER RECORD
CD	CHORD DISTANCE
CMD	CONCRETE MONUMENT AND DISK
D.E.	DRAINAGE EASEMENT
L	ARC LENGTH
L.A.E.	LIMITED ACCESS EASEMENT
LB	LICENSED BUSINESS
N.R.	NON-RADIAL
ORB	OFFICIAL RECORDS BOOK
P.B.	PLAT BOOK
PC	POINT OF CURVATURE
PCC	POINT OF COMPOUND CURVATURE
PRC	POINT OF REVERSE CURVATURE
PCP	PERMANENT CONTROL POINT
PG.	PAGE
PI	POINT OF INTERSECTION
P.O.B.	POINT OF BEGINNING
PRM	PERMANENT REFERENCE MONUMENT
PT	POINT OF TANGENCY
R	RADIUS
RAD.	RADIAL
RGE	RANGE
RP	RADIUS POINT
R/W	RIGHT-OF-WAY
SEC	SECTION
TWP	TOWNSHIP
IRC	IRON ROD WITH CAP
EL.=	ELEVATION
NAVD 88'	NORTH AMERICAN VERTICAL DATUM OF 1988
U.E.	UTILITY EASEMENT
W.S.E.	WATER AND SEWER EASEMENT

LEGEND OF SYMBOLS

	PLAT BOUNDARY
	PARCEL LINE
	EASEMENT LINE
	ROAD CENTER LINE
	SECTION LINE
— · · — · · —	MATCH LINE
(##)	LOT NUMBER
•	PRM, 4x4 CMD OR IRC STAMPED "PRM KHA LB 696" OR AS NOTED
•	PCP, NAIL AND DISC STAMPED" "PCP KHA LB 696"
0	LOT CORNER

REVISION	DATE	BY
INDIAN RIVER COUNTY COMMENTS	03/06/2019	MJP
INDIAN RIVER COUNTY COMMENTS	04/10/2019	MJP
INDIAN RIVER COUNTY COMMENTS	05/06/2019	MJP

SHEET 6 OF 8



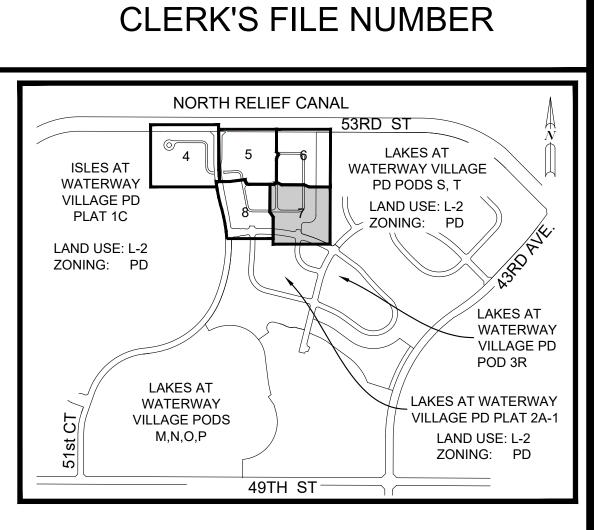


PLAT BOOK

PAGE

CFN

NORTH GRAPHIC SCALE IN FEET 30



KEY MAP N.T.S.

LEGEND OF SYMBOLS

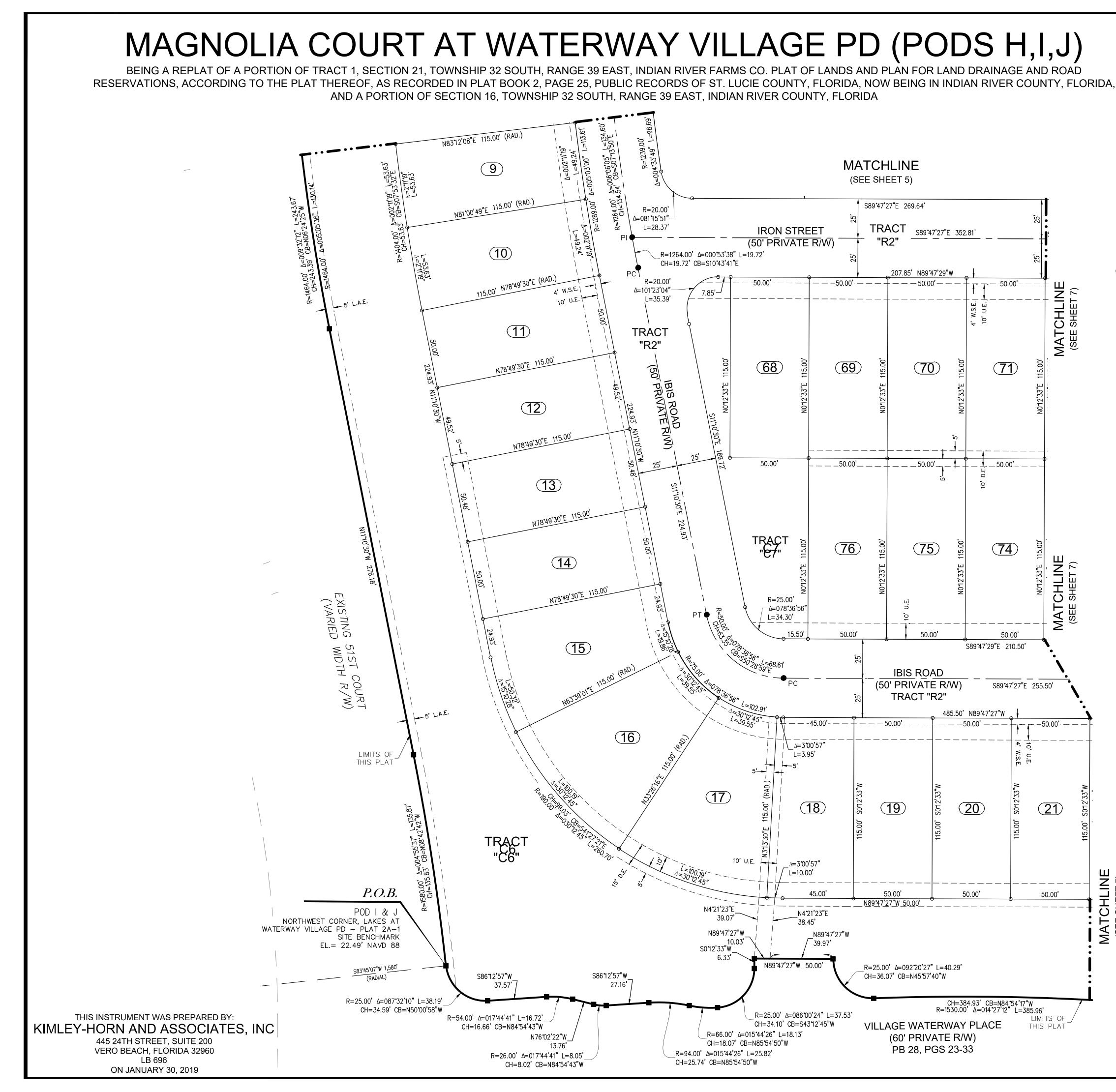
	PLAT BOUNDARY
	PARCEL LINE
	EASEMENT LINE
	ROAD CENTER LINE
	SECTION LINE
	MATCH LINE
(##)	LOT NUMBER
•	PRM, 4x4 CMD OR IRC STAMPED "PRM KHA LB 696" OR AS NOTED
•	PCP, NAIL AND DISC STAMPED" "PCP KHA LB 696"
o	LOT CORNER

ABBREVIATIONS

Δ	DELTA (CENTRAL ANGLE)
СВ	CHORD BEARING
CCR	CERTIFIED CORNER RECORD
CD	CHORD DISTANCE
CMD	CONCRETE MONUMENT AND DISK
D.E.	DRAINAGE EASEMENT
L	ARC LENGTH
L.A.E.	LIMITED ACCESS EASEMENT
LB	LICENSED BUSINESS
N.R.	NON-RADIAL
ORB	OFFICIAL RECORDS BOOK
P.B.	PLAT BOOK
PC	POINT OF CURVATURE
PCC	POINT OF COMPOUND CURVATURE
PRC	POINT OF REVERSE CURVATURE
PCP	PERMANENT CONTROL POINT
PG.	PAGE
PI	POINT OF INTERSECTION
P.O.B.	POINT OF BEGINNING
PRM	PERMANENT REFERENCE MONUMENT
PT	POINT OF TANGENCY
R	RADIUS
RAD.	RADIAL
RGE	RANGE
RP	RADIUS POINT
R/W	RIGHT-OF-WAY
SEC	SECTION
TWP	TOWNSHIP
IRC	IRON ROD WITH CAP
EL.=	ELEVATION
NAVD 88'	
U.E.	
W.S.E.	WATER AND SEWER EASEMENT

REVISION	DATE	BY
INDIAN RIVER COUNTY COMMENTS	03/06/2019	MJP
INDIAN RIVER COUNTY COMMENTS	04/10/2019	MJP
INDIAN RIVER COUNTY COMMENTS	05/06/2019	MJP

SHEET 7 OF 8



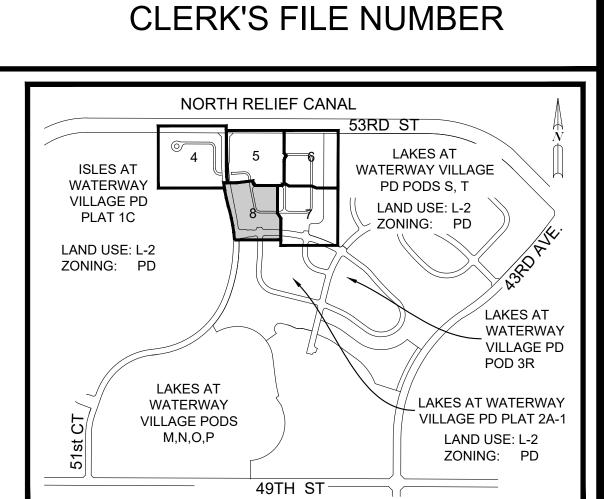


PLAT BOOK

PAGE

CFN

NOR GRAPHIC SCALE IN FEET 15 30



KEY MAP N.T.S.

LEGEND OF SYMBOLS

	PLAT BOUNDARY
	PARCEL LINE
	EASEMENT LINE
	ROAD CENTER LINE
	SECTION LINE
— · · · — · · 	MATCH LINE
(##)	LOT NUMBER
•	PRM, 4x4 CMD OR IRC STAMPED "PRM KHA LB 696" OR AS NOTED
•	PCP, NAIL AND DISC STAMPED" "PCP KHA LB 696"
o	LOT CORNER

ABBREVIATIONS

Δ	DELTA (CENTRAL ANGLE)
CB	CHORD BEARING
CCR	CERTIFIED CORNER RECORD
CD	CHORD DISTANCE
CMD	CONCRETE MONUMENT AND DISK
D.E.	DRAINAGE EASEMENT
L	ARC LENGTH
L.A.E.	LIMITED ACCESS EASEMENT
LB	LICENSED BUSINESS
N.R.	NON-RADIAL
ORB	OFFICIAL RECORDS BOOK
P.B.	PLAT BOOK
PC	POINT OF CURVATURE
PCC	POINT OF COMPOUND CURVATURE
PRC	POINT OF REVERSE CURVATURE
PCP	PERMANENT CONTROL POINT
PG.	PAGE
PI	POINT OF INTERSECTION
P.O.B.	POINT OF BEGINNING
PRM	PERMANENT REFERENCE MONUMENT
PT	POINT OF TANGENCY
R	RADIUS
RAD.	RADIAL
RGE	RANGE
RP	RADIUS POINT
R/W	RIGHT-OF-WAY
SEC	SECTION
TWP	TOWNSHIP
IRC	IRON ROD WITH CAP
EL.=	ELEVATION
NAVD 88'	NORTH AMERICAN VERTICAL DATUM OF 1988
U.E.	UTILITY EASEMENT
W.S.E.	WATER AND SEWER EASEMENT

REVISION	DATE	BY
INDIAN RIVER COUNTY COMMENTS	03/06/2019	MJP
INDIAN RIVER COUNTY COMMENTS	04/10/2019	MJP
INDIAN RIVER COUNTY COMMENTS	05/06/2019	MJP

CHLINE SHEET 7) MA^(SE)

SHEET 8 OF 8