

# COUNTY OWNED PROPERTY FOR SURPLUS (2019) MAP BOOK INDIAN RIVER COUNTY, FLORIDA

MAP BOOK DATE: March 13, 2019

# MAP LEGEND

# **County Owned Property (Feb 2019)**



SURPLUS PROPERTY

## **Government Facilities**

- COUNTY GOVERNMENT
- LOCAL GOVERNMENT
- **♪** school
- HOSPITAL
- **\*** FIRE STATION
- LAW ENFORCEMENT
- COUNTY PARK
- CITY PARK
- BOAT RAMP
- CANOE LAUNCH
- CANOE LANDING

### **IRC Address Points**

### Development Status

- SINGLE FAMILY RESIDENTIAL
- MULTI-FAMILY RESIDENTIAL
- GROUP QUARTERS
- MOBILE HOME RESIDENTIAL
- COMMERCIAL
- AGRICULTURE
- ALL OTHER DEVELOPED
- UNDEVELOPED



IRC CONSERVATION LANDS



PUBLIC PARK



MUNICIPAL BOUNDARIES



COUNTY BOUNDARY



Indian River County GIS Dept. 1800 27th Street, Building B Vero Beach, FL 32960

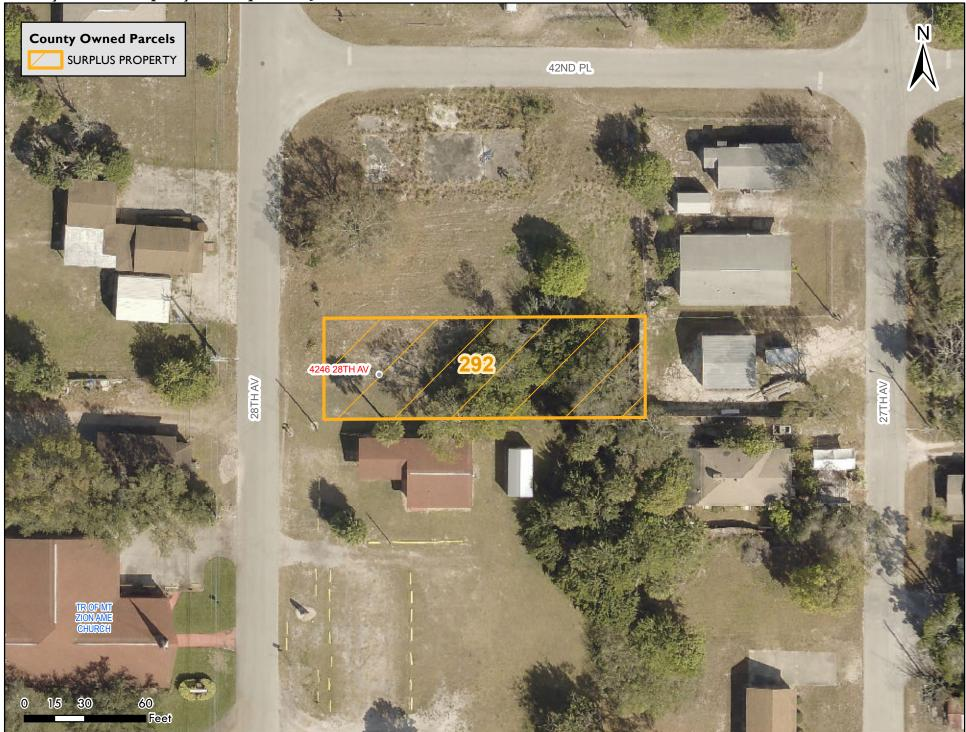
Data Sources: IRCGIS, IRCPA 2019 Source of Aerial Imagery: Pictometry, Jan - Feb 2019; Western portion of County: FDOR, March 2018

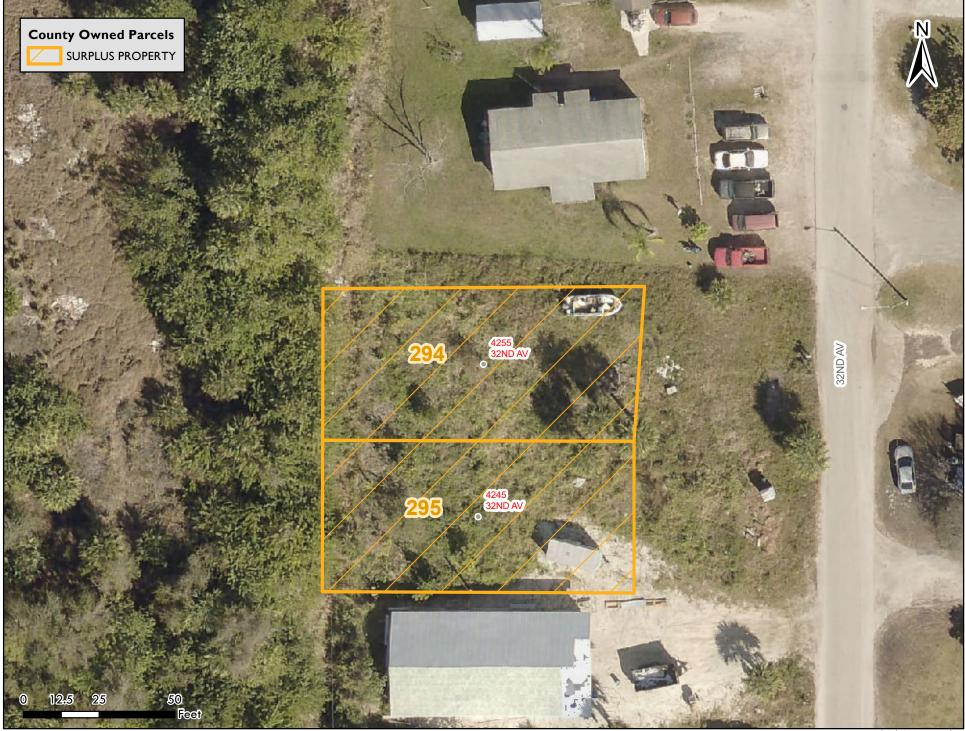




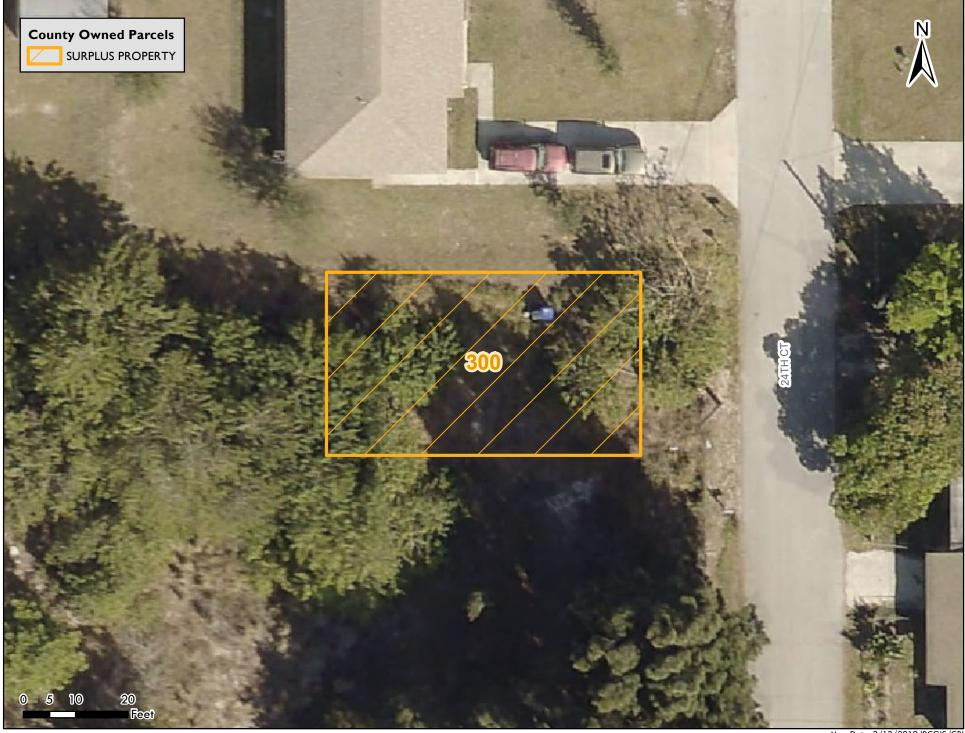


Map ID 265: SURPLUS PROPERTY: ESCHEATMENT PROPERTY (VACANT LOT)











Map ID 432: SURPLUS PROPERTY: ESCHEATMENT PROPERTY (VACANT LOT)

Map Date: 3/13/2019 IRCGIS/CPL