SUMMARY PAGE: Subject Property 1

GENERAL

Applicant: Indian River Land Trust, Inc

Location: Southeast corner of 79th Street and U.S. Highway 1

Acreage: ±11.59 acres

Existing Land Use Designation: C/I, Commercial/ Industrial

Requested Land Use Designation: M-1, Medium Density Residential-1 (up to 8 units/acre)

Existing Zoning: CL, Limited Commercial District

Requested Zoning: RM-6, Multi-Family Residential District (up to 6 units/acre)

Existing Land Use: Vacant/Undeveloped

ADJACENT LAND

North: Home Furnishing Shops/Hobart Landing Sub.; CL and RM-6 Zoning Districts

West: Vacant; CH, Heavy Commercial District

South: Christ the King Presbyterian Church; CL, Limited Commercial District East: Vacant; RM-6, Multiple-Family Residential District (up to 6 units/acre)

INFRASTRUCTURE

Water and sewer available

ENVIRONMENTAL CONSTRAINTS

None

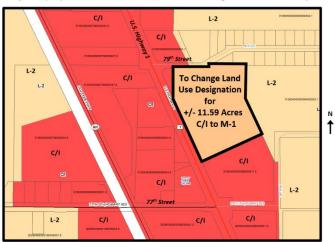
PUBLIC NOTIFICATION

	Planning and Zoning Commission	Board of County Commissioners	Board of County Commissioners
Staff Contact:	Bill Schutt	Bill Schutt	Bill Schutt
Date Advertised:	September 9, 2018	November 4, 2018	February 17, 2019
# of Surrounding Property Owner Notifications:	46	46	46
Date Notification Mailed:	September 10, 2018	November 5, 2018	February 18, 2019
Date Sign Posted:	September 10, 2018	November 5, 2018	February 18, 2019

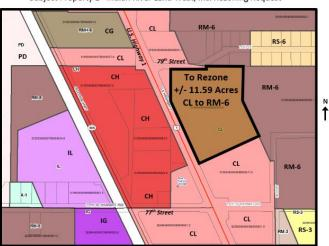
STAFF RECOMMENDATION

Staff supports the request

Subject Property 1 - Indian River Land Trust, Inc. Land Use Designation Amendment Request



Subject Property 1 - Indian River Land Trust, Inc. Rezoning Request



SUMMARY PAGE: Subject Property 2

GENERAL

Applicant: Schwerin Asset Advisors, LLC

Location: Northeast corner of 41st Street and U.S. Highway 1

Acreage: ±11.44 acres

Existing Land Use Designation: M-1, Medium Density Residential-1 (up to 8 units/acre)

Requested Land Use Designation: C/I, Commercial/Industrial

Existing Zoning: RM-6, Multi-Family Residential District (up to 6 units/acre)

Requested Zoning: CL, Limited Commercial District (± 10.61 Acres); OCR, Office,

Commercial, Residential District (± 0.83 Acres)

Existing Land Use: Vacant

ADJACENT LAND

North: Vacant/Pinson Sub.; RM-6, Multi-Family Residential District (up to 6 units/acre)

South: 41st Street and Vacant; CG, General Commercial District

East: Vacant; RM-6, Multi-Family Residential District (up to 6 units/acre)

West: U.S. Highway 1, Gas Station & Retail; CG, General Commercial District

INFRASTRUCTURE

Water and sewer available

ENVIRONMENTAL CONSTRAINTS

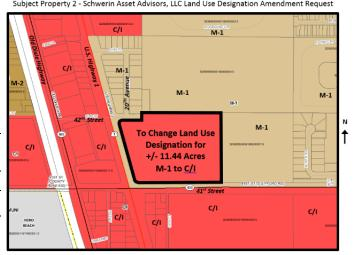
None

PUBLIC NOTIFICATION

	Planning and Zoning Commission	Board of County Commissioners	Board of County Commissioners
Staff Contact:	Bill Schutt	Bill Schutt	Bill Schutt
Date Advertised:	Sept. 9, 2018	November 4, 2018	February 17, 2019
# of Surrounding Property Owner Notifications:	operty Owner 17		17
Date Notification Mailed:	September 10, 2018	November 5, 2018	February 18, 2019
Date Sign Posted: September 10, 2018		November 5, 2018	February 18, 2019

STAFF RECOMMENDATION

Staff supports the request



Subject Property 1 - Schwerin Asset Advisors, LLC Rezoning Request

