
Indian River County, Florida Property Appraiser



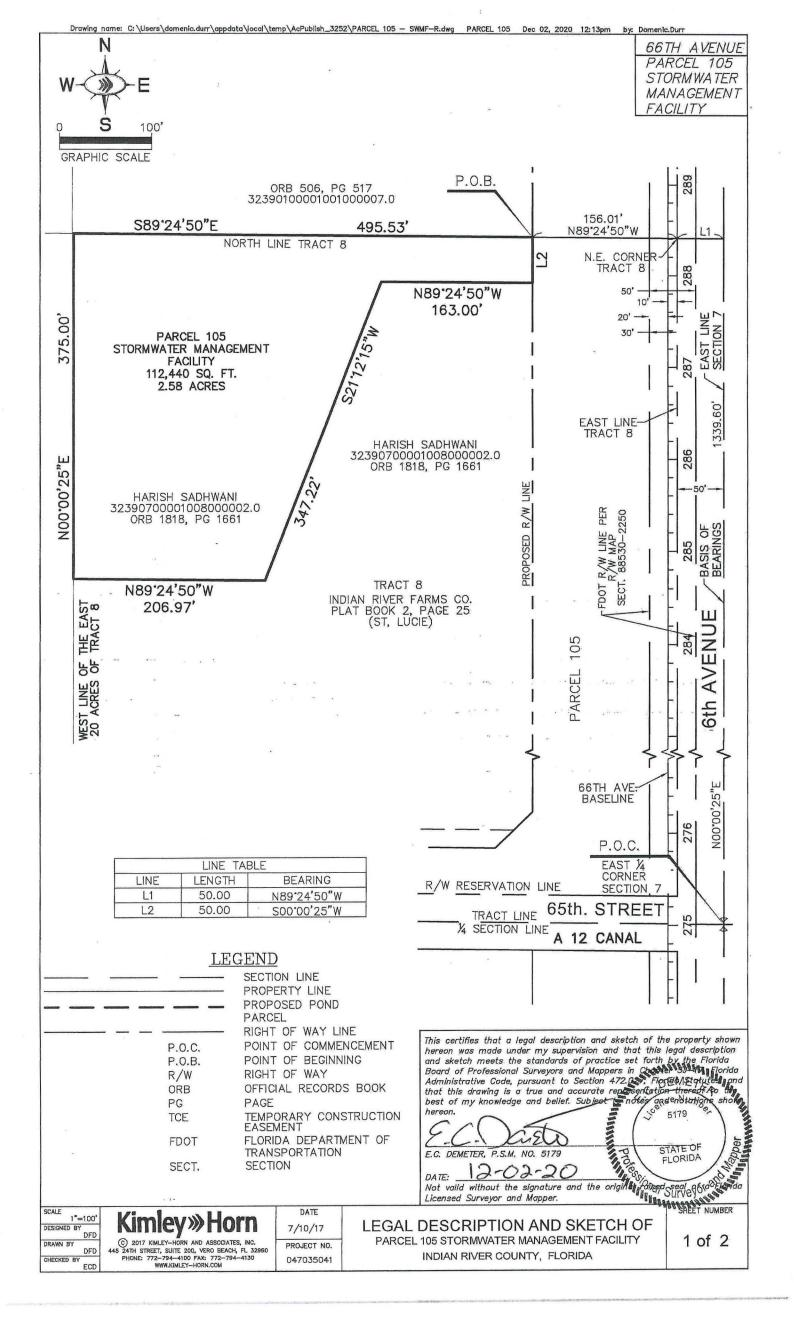
 ParceIID
 OwnerName
 PropertyAddress

 32390700001008000002.0
 SADHWANI HARISH AND DEEPT
 6600 65TH ST VERO BEACH, FL 32967

Notes



https://indianriverfl-auditor-classic.ddti.net/PrintMap.aspx



MANAGEMENT FACILITY

by: Domenic.Durr

STORMWATER MANAGEMENT FACILITY

Drawing name: C: \Users\domenic.durr\appdata\)ocal\temp\AcPublish_3252\PARCEL 105 - SWMF-R.dwg PARCEL 105-2 Dec 02, 2020 12:13pm

LEGAL DESCRIPTION

ALL THAT CERTAIN PIECE, PARCEL OR TRACT OF LAND SITUATE, LYING AND BEING A PORTION OF TRACT 8, SECTION 7, TOWNSHIP 32 SOUTH, RANGE 39 EAST, ACCORDING TO THE LAST GENERAL PLAT OF LANDS OF THE INDIAN RIVER FARMS COMPANY AS RECORDED IN PLAT BOOK 2, PAGE 25 OF THE PUBLIC RECORDS OF ST. LUCIE COUNTY, FLORIDA, NOW LYING AND BEING IN INDIAN RIVER COUNTY, FLORIDA; SAID LANDS BEING MORE PARTICULARLY DESCRIBED AS FOLLOWS, TO WIT;

COMMENCING FOR REFERENCE AT THE EAST $\frac{1}{4}$ CORNER OF SAID SECTION 7;

THENCE, BEARING NORTH 00'00'25" EAST, ALONG THE EAST LINE OF SAID SECTION 7, A DISTANCE OF 1339.60 FEET TO A POINT;

THENCE, LEAVING SAID EAST LINE, BEARING NORTH 89°24'50" WEST, A DISTANCE OF 50.00 FEET TO THE NORTHEAST CORNER OF SAID TRACT 8;

THENCE, BEARING NORTH 89.24'50" WEST, ALONG THE NORTH LINE OF SAID TRACT 8, A DISTANCE OF 156.01 FEET TO THE POINT AND PLACE OF BEGINNING OF THE HEREIN DESCRIBED PARCEL;

THENCE, LEAVING SAID NORTH LINE, BEARING SOUTH 00'00'25" WEST, A DISTANCE OF 50.00 FEET TO A POINT;

THENCE, BEARING NORTH 89'24'50" WEST, A DISTANCE OF 163.00 FEET TO A POINT;

THENCE, BEARING SOUTH 2112'15" WEST, A DISTANCE OF 347.22 FEET TO A POINT;

THENCE, BEARING NORTH 89'24'50" WEST, A DISTANCE OF 206.97 FEET TO A POINT ON THE WEST LINE OF THE EAST 20 ACRES OF SAID TRACT 8;

THENCE, BEARING NORTH 00'00'25" EAST, ALONG SAID WEST LINE, A DISTANCE OF 375.00 FEET TO A POINT ON THE AFOREMENTIONED NORTH LINE OF SAID TRACT 8; THENCE, LEAVING SAID WEST LINE, BEARING SOUTH 89'24'50" EAST, ALONG SAID NORTH LINE, A DISTANCE OF 495.53 FEET TO THE POINT OF BEGINNING.

THE ABOVE DESCRIBED PREMISES CONTAIN AN AREA OF 112,440 SQUARE FEET OR 2.58 ACRES, MORE OR LESS. SUBJECT TO ALL EASEMENTS, CONDITIONS AND RESTRICTIONS AS CONTAINED WITHIN THE CHAIN OF TITLE.

SURVEYORS NOTES

1) THIS IS A SKETCH OF LEGAL DESCRIPTION ONLY, NOT A BOUNDARY RETRACEMENT SURVEY.

2) THE BEARING BASE FOR THIS SURVEY, IS THE EAST LINE OF SECTION 7. SAID LINE BEARS NORTH 00'00'25" EAST.

3) THE SCALE OF THIS DRAWING MAY HAVE BEEN DISTORTED DURING REPRODUCTION PROCESSES.

4) THIS LEGAL DESCRIPTION AND SKETCH IS BASED ON THE PRELIMINARY RIGHT OF WAY MAP FOR 66TH AVENUE PREPARED BY BURDETTE AND ASSOCIATES, DATED 10-10-06, AS DIRECTED BY INDIAN RIVER COUNTY, FLORIDA.

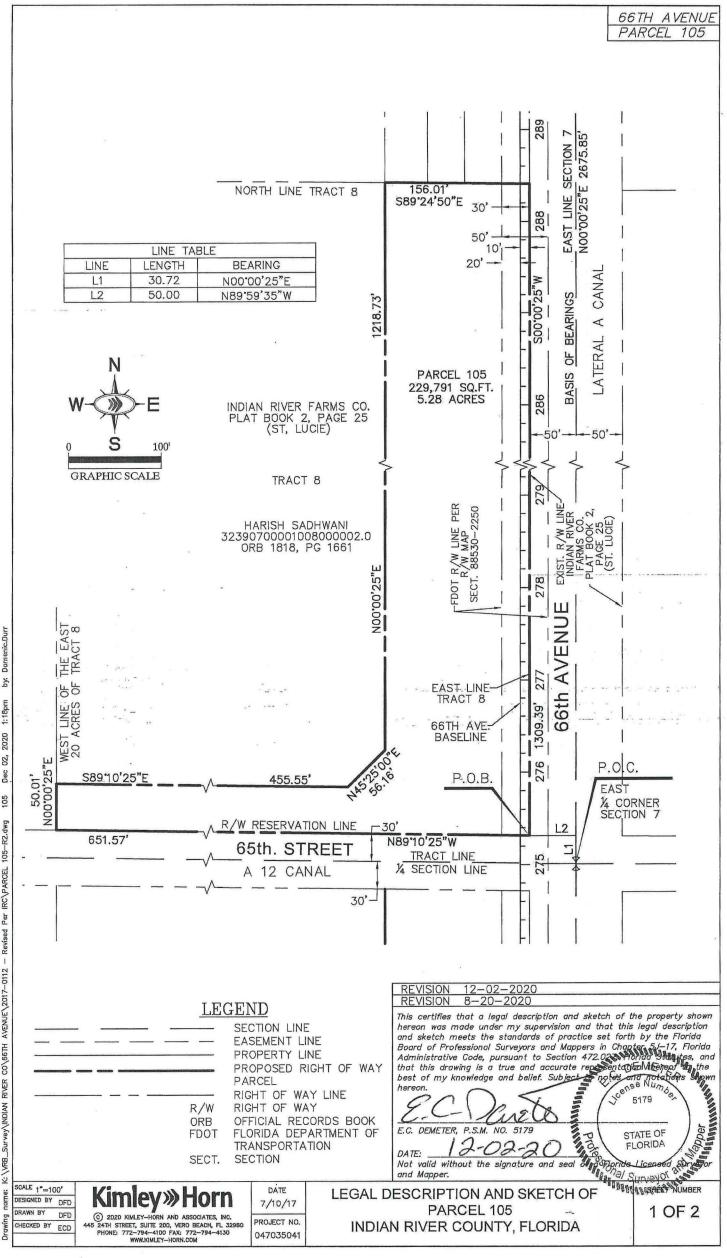
SCALE N/A DESIGNED BY DFD DRAWN BY DFD CHECKED BY

© 2017 KIMLEY-HORN AND ASSOCIATES, INC. 445 24TH STREET, SUITE 200, VERO BEACH, FL 32960 PHONE: 772-794-4100 FAX: 772-794-4130 WWW.KIMLEY-HORN.COM

7/10/17 PROJECT NO. 047035041

DATE

LEGAL DESCRIPTION AND SKETCH OF PARCEL 105 STORMWATER MANAGEMENT FACILITY INDIAN RIVER COUNTY, FLORIDA SHEET NUMBER



2020 Dec 02, 105 105-R2.dwg K: \VRB_Survey \INDIAN RIVER CO \66TH AVENUE \2017-0112 - Revised Per IRC \PARCEL

name:

LEGAL DESCRIPTION RIGHT OF WAY PARCEL

ALL THAT CERTAIN PIECE, PARCEL OR TRACT OF LAND SITUATE, LYING AND BEING A PORTION OF TRACT 8, SECTION 7, TOWNSHIP 32 SOUTH, RANGE 39 EAST, ACCORDING TO THE LAST GENERAL PLAT OF LANDS OF THE INDIAN RIVER FARMS COMPANY AS RECORDED IN PLAT BOOK 2, PAGE 25 OF THE PUBLIC RECORDS OF ST. LUCIE COUNTY, FLORIDA, NOW LYING AND BEING IN INDIAN RIVER COUNTY, FLORIDA; SAID LANDS BEING MORE PARTICULARLY DESCRIBED AS FOLLOWS, TO WIT TO WIT:

COMMENCING FOR REFERENCE AT THE EAST 1/4 CORNER OF SAID SECTION 7;

THENCE, BEARING NORTH 00'00'25" EAST, ALONG THE EAST LINE OF SAID SECTION 7, A DISTANCE OF 30.72 FEET TO A POINT;

THENCE, LEAVING SAID EAST LINE, BEARING NORTH 89'59'35" WEST, A DISTANCE OF 50.00 FEET TO A POINT ON THE NORTH RIGHT OF WAY LINE OF 65TH STREET AND THE POINT AND PLACE OF BEGINNING OF THE HEREIN DESCRIBED PARCEL; OF

THENCE, BEARING NORTH 89'10'25" WEST, ALONG SAID NORTH LINE, A DISTANCE OF 651.57 FEET TO A POINT ON THE WEST LINE OF THE EAST 20 ACRES OF SAID TRACT 8;

THENCE, LEAVING SAID NORTH LINE, BEARING NORTH 00'00'25" EAST, ALONG SAID WEST LINE, A DISTANCE OF 50.01 FEET TO A POINT;

THENCE, LEAVING SAID WEST LINE, BEARING SOUTH 89'10'25" EAST, A DISTANCE OF 455.55 FEET TO A POINT;

THENCE, BEARING NORTH 45'25'00" EAST, A DISTANCE OF 56.16 FEET TO A POINT;

THENCE, BEARING NORTH 00'00'25" EAST, A DISTANCE OF 1,218.73 FEET TO A POINT ON THE NORTH LINE OF SAID TRACT 8;

THENCE, BEARING SOUTH 89°24'50" EAST, ALONG SAID NORTH LINE, A DISTANCE OF 156.01 FEET TO A POINT ON THE EAST LINE OF SAID TRACT 8;

THENCE, BEARING SOUTH 00'00'25" WEST, ALONG THE EAST LINE OF SAID TRACT 8, A DISTANCE OF 1,309.39 FEET TO THE POINT OF BEGINNING.

THE ABOVE DESCRIBED PREMISES CONTAIN AN AREA OF 229,791 SQUARE FEET OR 5.28 ACRES, MORE OR LESS. SUBJECT TO ALL EASEMENTS, CONDITIONS AND RESTRICTIONS AS CONTAINED WITHIN THE CHAIN OF TITLE.

PROPOSED ACQUISITION PARCEL ACREAGE	I	5.28	ACRES	
PORTION OF THE ACQUISITION PARCEL THAT IS ENCUMBERED BY THE FDOT RIGHT-OF-WAY	II	0.90	ACRES	

SURVEYORS NOTES

1) THIS IS A SKETCH OF LEGAL DESCRIPTION ONLY, NOT A BOUNDARY RETRACEMENT SURVEY.

2) THE BEARING BASE FOR THIS SURVEY, IS THE EAST LINE OF SECTION 7. SAID LINE BEARS NORTH 00 00 $^{\prime}25''$ EAST.

3) THE SCALE OF THIS DRAWING MAY HAVE BEEN DISTORTED DURING REPRODUCTION PROCESSES.

DATE

7/10/17

PROJECT NO.

047035041

4) THIS LEGAL DESCRIPTION AND SKETCH IS BASED ON THE PRELIMINARY RIGHT OF WAY MAP FOR 66TH AVENUE PREPARED BY BURDETTE AND ASSOCIATES, DATED 10-10-06, AS DIRECTED BY INDIAN RIVER COUNTY, FLORIDA.

	SCALE	N/A	Vinalar ()) Harris
	DESIGNED BY	DFD	Kimlev»Horn
	DRAWN BY	DFD	C 2020 KIMLEY-HORN AND ASSOCIATES, INC.
	CHECKED BY	ECD	445 24TH STREET, SUITE 200, VERO BEACH, FL 32950 PHONE: 772-794-4100 FAX: 772-794-4130
			WWW.KIMLEY-HORN.COM

LEGAL DESCRIPTION AND SKETCH OF PARCEL 105 INDIAN RIVER COUNTY, FLORIDA

66TH AVENUE PARCEL

105