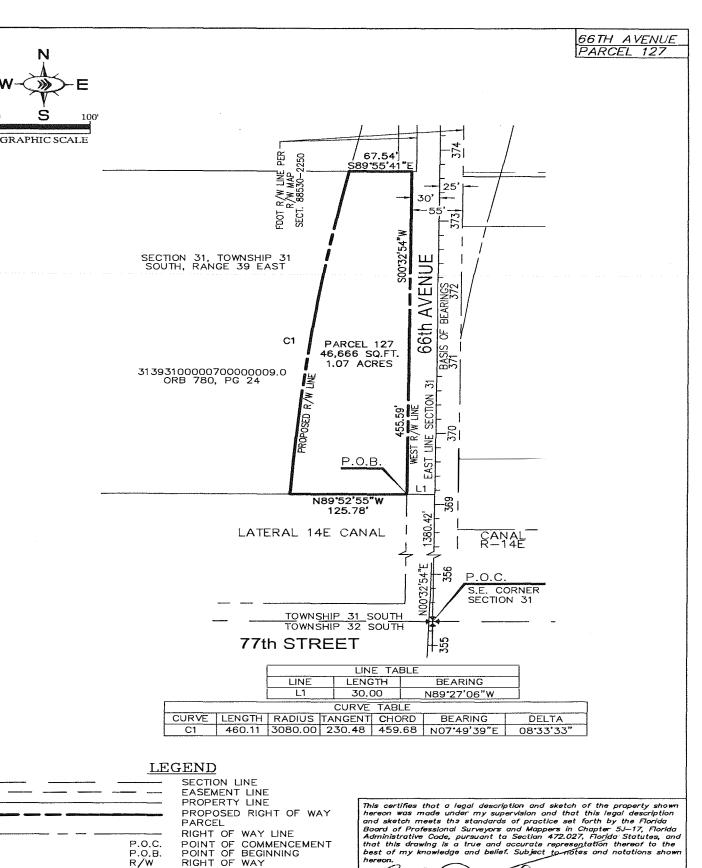
COMPOSITE EXHIBIT "A"

LEGAL DESCRIPTIONS AND SKETCHES OF PARCELS 127, 128, 130, 132, AND 151

TO

A RESOLUTION BY THE BOARD OF COUNTY COMMISSIONERS OF INDIAN RIVER COUNTY, FLORIDA, DECLARING A REASONABLE NECESSITY TO ACQUIRE CERTAIN REAL PROPERTY FOR THE PURPOSES OF IMPROVING AND RECONSTRUCTING 66TH AVENUE, INCLUDING SIDE STREET, INTERSECTION, SIDEWALK AND WATER RETENTION POND IMPROVEMENTS; AUTHORIZING THE COUNTY ATTORNEY OR ITS OUTSIDE COUNSEL TO ACQUIRE THE ATTACHED PROPERTIES BY THE INSTITUTION OF PROCEEDINGS IN EMINENT DOMAIN, AND PROVIDING AN EFFECTIVE DATE.



PRIGHT OF WAY LINE
POINT OF COMMENCEMENT
POINT OF BEGINNING
RIGHT OF WAY OFFICIAL RECORDS BOOK PAGE FLORIDA DEPARTMENT OF TRANSPORTATION

E.C. DEMETER. P.S.M. NO. 5179 JUL 2 4 2017

DATE:

Not valid without the signature and the original raised seal of a Florida Licensed Surveyor and Mapper.

SHEET NUMBER

SCALE 1"=100"
DESIGNED BY DFD DRAWN BY DFD CHECKED BY ECD

š

1.38pm

2017 ĕ

₹

12

127--R.dwg

IRC\PARCEL

Ravised Per

AVENUE\2017--0112 --

CO\867H

Secrety\NDIAN RIVER

듷

Kimley» Horn
© 2017 KILLT-HORN AND ASSOCIATE, INC.
30 2017 KILLT-HORN AND ASSOCIATE, INC.
30 2011 STREET, SUITE 200, WEBG.BEAGS, FI. 320
PHONE: 772-784-4130 FAX: 772-784-4130
WYNKKALEY-HORN.COM

ORB

FDOT

SECT.

PG

DATE 7/10/17 PROJECT NO. 047035041

SECTION

LEGAL DESCRIPTION AND SKETCH OF PARCEL 127 INDIAN RIVER COUNTY, FLORIDA

1 OF 2

ALL THAT CERTAIN PIECE, PARCEL OR TRACT OF LAND SITUATE, LYING AND BEING A PORTION OF SECTION 31, TOWNSHIP 31 SOUTH, RANGE 39 EAST, INDIAN RIVER COUNTY, FLORIDA; SAID LANDS BEING MORE PARTICULARLY DESCRIBED AS FOLLOWS, TO WIT;

COMMENCING FOR REFERENCE AT THE SOUTHEAST CORNER OF SAID SECTION 31;

THENCE, BEARING NORTH 00 $^{\circ}32'54''$ EAST, ALONG THE EAST LINE OF SAID SECTION 31, A DISTANCE OF 1,380.42 FEET TO A POINT;

THENCE, LEAVING SAID EAST LINE, BEARING NORTH 89°27'06" WEST, A DISTANCE OF 30.00 FEET TO THE WEST RIGHT OF WAY LINE OF 66TH AVENUE AND THE POINT AND PLACE OF BEGINNING OF THE HEREIN DESCRIBED PARCEL;

THENCE, BEARING NORTH 89.52.55" WEST, A DISTANCE OF 125.78 FEET TO A POINT;

SAID POINT BEING THE BEGINNING OF A NON TANGENT CURVE CONCAVE EASTERLY, HAVING A RADIUS OF 3,080.00 FEET, A CENTRAL ANGLE OF 08"33"33", A CHORD LENGTH OF 459.68 FEET BEARING NORTH 07"49"39" EAST;

THENCE, NORTHERLY ALONG THE ARC OF SAID CURVE, A DISTANCE OF 460.11 FEET TO A POINT;

THENCE, BEARING SOUTH $89^{\circ}55^{\circ}41^{\circ}$ EAST, A DISTANCE OF 67.54 FEET TO A POINT ON THE WEST RIGHT OF WAY LINE OF 66TH AVENUE;

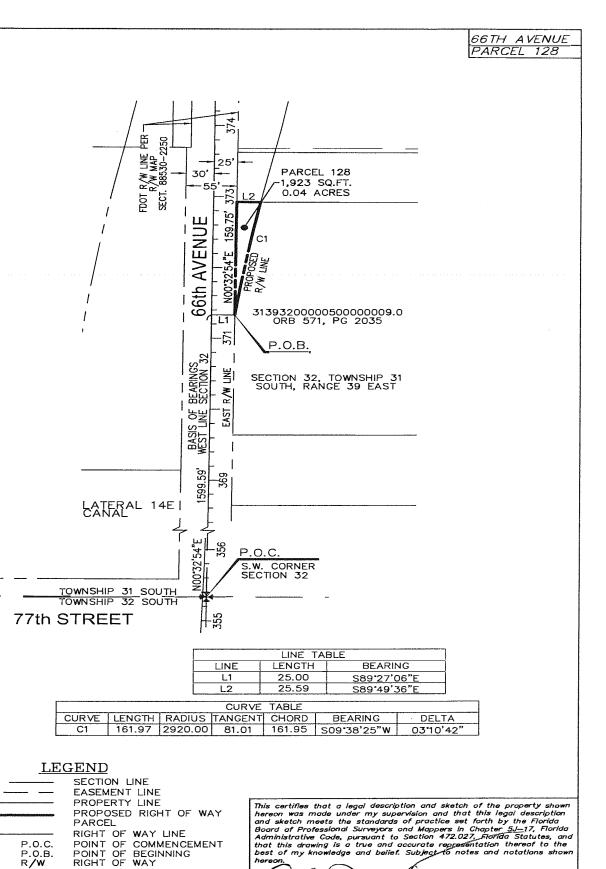
THENCE, BEARING SOUTH 00 $^{\circ}32'54''$ WEST, ALONG SAID WEST LINE, A DISTANCE OF 455.59 FEET TO THE POINT OF BEGINNING.

THE ABOVE DESCRIBED PREMISES CONTAIN AN AREA OF 46,666 SQUARE FEET OR 1.07 ACRES, MORE OR LESS. SUBJECT TO ALL EASEMENTS, CONDITIONS AND RESTRICTIONS AS CONTAINED WITHIN THE CHAIN OF TITLE.

SURVEYORS NOTES

- 1) THIS IS A SKETCH OF LEGAL DESCRIPTION ONLY, NOT A BOUNDARY RETRACEMENT SURVEY.
- 2) THE BEARING BASE FOR THIS SURVEY, IS THE EAST LINE OF SECTION 31. SAID LINE BEARS NORTH 00 32 54 EAST.
- 3) THE SCALE OF THIS DRAWING MAY HAVE BEEN DISTORTED DURING REPRODUCTION PROCESSES.
- 4) THIS LEGAL DESCRIPTION AND SKETCH IS BASED ON THE PRELIMINARY RIGHT OF WAY MAP FOR 66TH AVENUE PREPARED BY BURDETTE AND ASSOCIATES, DATED 10-10-06, AS DIRECTED BY INDIAN RIVER COUNTY, FLORIDA.

CALE	N/A	Γ
ESIGNED BY	DFD	
RAWN BY	DFD	
HBCKED BY	ECD	



POINT OF WAY LINE
POINT OF COMMENCEMENT
POINT OF BEGINNING
RIGHT OF WAY

ORB OFFICIAL RECORDS BOOK PG

FLORIDA DEPARTMENT OF TRANSPORTATION **FDOT** SECT. SECTION

This certifies that a legal description and sketch of the property shown hereon was made under my supervision and that this legal description and sketch meets the standards of practice set forth by the Florida Board of Professional Surveyors and Mappers in Chapter 54—17, Florida Administrative Code, pursuant to Section 472.027, Florida Statutes, and that this drawing is a true and accurate representation thereof to the best of my knowledge and belief. Subject to notes and notations shown

ے (E.C. DEMETER, P.S.M. NO. 5179

illi 2 4 2017

DATE: # LUST

Not valid without the signature and the original raised seal of a Florida

Licensed Surveyor and Mapper.

SHEET NUMBER

BESIGNED BY DFD DRAWN BY DFD CHECKED BY ECD

Domenta Dun

ä

5: 36pm

2017

3 28

128-R.dwg

Revised Per IRC\PARCEL

AVENUE\2017--0112 --

K:\VRB_Survey\INDIAN RIVER CO\863TH

Kimley >>> Horn
© 2017 KIMLEY-HOPR AND ASSICIATES, IN2017 STREET, SUITE 200, VERO GEACH, FL 320
PHONE: 772-794-4100 FAX: 772-794-4130
WHINKEAREY-HORNLOOM

100'

GRAPHIC SCALE

DATE 7/10/17 PROJECT NO. 047035041 LEGAL DESCRIPTION AND SKETCH OF PARCEL 128 INDIAN RIVER COUNTY, FLORIDA

1 OF 2

ALL THAT CERTAIN PIECE, PARCEL OR TRACT OF LAND SITUATE, LYING AND BEING A PORTION OF SECTION 32, TOWNSHIP 31 SOUTH, RANGE 39 EAST, INDIAN RIVER COUNTY, FLORIDA; SAID LANDS BEING MORE PARTICULARLY DESCRIBED AS FOLLOWS, TO WIT;

COMMENCING FOR REFERENCE AT THE SOUTHWEST CORNER OF SAID SECTION 32;

THENCE, BEARING NORTH 00'32'54" EAST, ALONG THE WEST LINE OF SAID SECTION 32, A DISTANCE OF 1,599.59 FEET TO A POINT;

THENCE, LEAVING SAID WEST LINE, BEARING SOUTH 89°27'06" EAST, A DISTANCE OF 25.00 FEET TO A POINT ON THE EAST RIGHT OF WAY LINE OF 66TH AVENUE AND THE POINT AND PLACE OF BEGINNING OF THE HEREIN DESCRIBED PARCEL;

THENCE, BEARING NORTH 00"32"54" EAST, ALONG SAID EAST RIGHT OF WAY LINE, A DISTANCE OF 159.75 FEET TO A POINT;

THENCE, LEAVING SAID EAST RIGHT OF WAY LINE, BEARING SOUTH 89*49'36" EAST, A DISTANCE OF 25.59 FEET TO A POINT;

SAID POINT BEING THE BEGINNING OF A NON TANGENT CURVE CONCAVE EASTERLY, HAVING A RADIUS OF 2,920.00 FEET, A CENTRAL ANGLE OF 03"10"42", A CHORD LENGTH OF 161.95 FEET BEARING SOUTH 09"38"25" WEST;

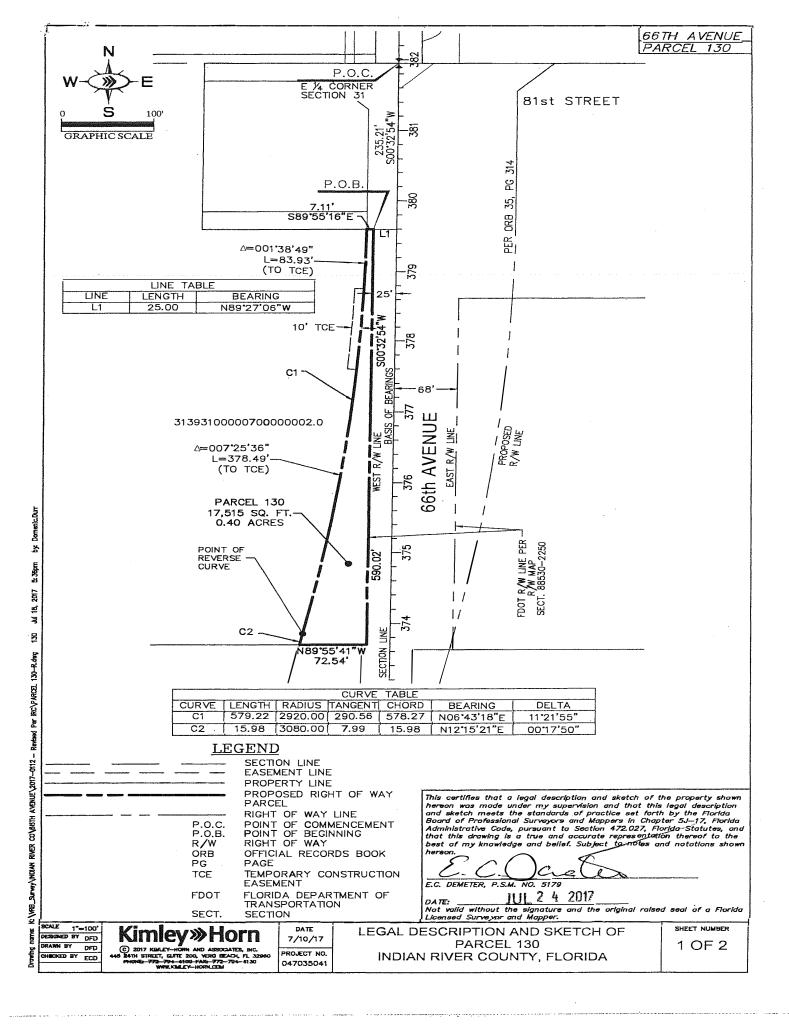
THENCE, SOUTHERLY ALONG THE ARC OF SAID CURVE, A DISTANCE OF 161.97 FEET TO THE POINT OF BEGINNING.

THE ABOVE DESCRIBED PREMISES CONTAIN AN AREA OF 1,923 SQUARE FEET OR 0.04 ACRES, MORE OR LESS. SUBJECT TO ALL EASEMENTS, CONDITIONS AND RESTRICTIONS AS CONTAINED WITHIN THE CHAIN OF TITLE.

SURVEYORS NOTES

- 1) THIS IS A SKETCH OF LEGAL DESCRIPTION ONLY, NOT A BOUNDARY RETRACEMENT SURVEY.
- 2) THE BEARING BASE FOR THIS SURVEY, IS THE WEST LINE OF SECTION 32. SAID LINE BEARS NORTH 00°32′54" EAST.
- 3) THE SCALE OF THIS DRAWING MAY HAVE BEEN DISTORTED DURING REPRODUCTION PROCESSES.
- 4) THIS LEGAL DESCRIPTION AND SKETCH IS BASED ON THE PRELIMINARY RIGHT OF WAY MAP FOR 66TH AVENUE PREPARED BY BURDETTE AND ASSOCIATES, DATED 10-10-06, AS DIRECTED BY INDIAN RIVER COUNTY, FLORIDA.

SCALE	N/A	Г
DESIGNED BY	DFD	ı
DRAWN BY	DFD	
CHECKED BY	ECD	



ALL THAT CERTAIN PIECE, PARCEL OR TRACT OF LAND SITUATE, LYING AND BEING A PORTION OF SECTION 31, TOWNSHIP 31 SOUTH, RANGE 39 EAST, INDIAN RIVER COUNTY, FLORIDA; SAID LANDS BEING MORE PARTICULARLY DESCRIBED AS FOLLOWS, TO WIT;

COMMENCING FOR REFERENCE AT THE EAST 1/4 CORNER OF SAID SECTION 31;

THENCE, BEARING SOUTH 00'32'54" WEST, ALONG THE EAST LINE OF SAID SECTION 31, A DISTANCE OF 235.21 FEET TO A POINT;

THENCE, LEAVING SAID EAST LINE, BEARING NORTH 89'27'06" WEST, A DISTANCE OF 25.00 FEET TO A POINT ON THE WEST RIGHT OF WAY LINE OF 66TH AVENUE AND THE POINT AND PLACE OF BEGINNING OF THE HEREIN DESCRIBED PARCEL;

THENCE, BEARING SOUTH 00°32'54" WEST, ALONG SAID WEST RIGHT OF WAY LINE, A DISTANCE OF 590.02 FEET TO A POINT;

THENCE, LEAVING SAID WEST RIGHT OF WAY LINE, BEARING NORTH 89°55'41" WEST, A DISTANCE OF 72.54 FEET TO A POINT;

SAID POINT BEING THE BEGINNING OF A NON TANGENT CURVE CONCAVE EASTERLY, HAVING A RADIUS OF 3,080.00 FEET, A CENTRAL ANGLE OF 0077'50", A CHORD LENGTH OF 15.98 FEET BEARING NORTH 12'15'21" EAST;

THENCE, NORTHERLY ALONG THE ARC OF SAID CURVE, A DISTANCE OF 15.98 FEET TO A POINT;

SAID POINT BEING THE BEGINNING OF A REVERSE CURVE CONCAVE WESTERLY, HAVING A RADIUS OF 2,920.00 FEET, A CENTRAL ANGLE OF 11°21'55", A CHORD LENGTH OF 578.27 FEET BEARING NORTH 06°43'18" EAST;

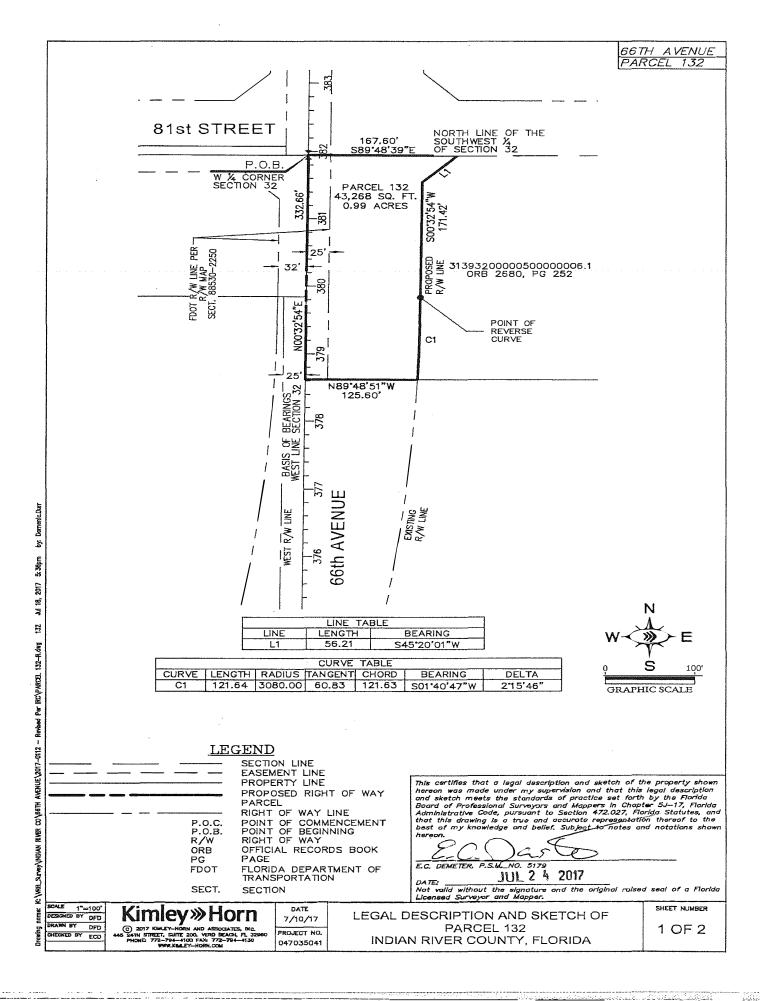
THENCE, NORTHERLY ALONG THE ARC OF SAID CURVE, A DISTANCE OF 579.22 FEET TO A POINT; THENCE, BEARING SOUTH 89'55'16" EAST, A DISTANCE OF 7.11 FEET TO THE POINT OF BEGINNING.

THE ABOVE DESCRIBED PREMISES CONTAIN AN AREA OF 17,515 SQUARE FEET OR 0.40 ACRES, MORE OR LESS. SUBJECT TO ALL EASEMENTS, CONDITIONS AND RESTRICTIONS AS CONTAINED WITHIN THE CHAIN OF TITLE.

SURVEYORS NOTES

- 1) THIS IS A SKETCH OF LEGAL DESCRIPTION ONLY, NOT A BOUNDARY RETRACEMENT SURVEY.
- 2) THE BEARING BASE FOR THIS SURVEY, IS THE EAST LINE OF SECTION 31. SAID LINE BEARS NORTH 00 32 54 EAST.
- 3) THE SCALE OF THIS DRAWING MAY HAVE BEEN DISTORTED DURING REPRODUCTION PROCESSES.
- 4) THIS LEGAL DESCRIPTION AND SKETCH IS BASED ON THE PRELIMINARY RIGHT OF WAY MAP FOR 66TH AVENUE PREPARED BY BURDETTE AND ASSOCIATES, DATED 10-10-06, AS DIRECTED BY INDIAN RIVER COUNTY, FLORIDA.

SCALE	N/A
DESIGNED BY	DFD
DRAWN BY	DFD
CHECKED BY	ECD



بقت القالة أن

وُقِيَّةُ وَكُونِ مِنْ مِنْ فِي فِي فَالْمُونِ فِي مِنْ مِنْ فِي مِنْ مِنْ مِنْ مِنْ مِنْ مِنْ مِنْ

ALL THAT CERTAIN PIECE, PARCEL OR TRACT OF LAND SITUATE, LYING AND BEING A PORTION OF SECTION 32, TOWNSHIP 31 SOUTH, RANGE 39 EAST, INDIAN RIVER COUNTY, FLORIDA; SAID LANDS BEING MORE PARTICULARLY DESCRIBED AS FOLLOWS, TO WIT;

BEGINNING FOR REFERENCE AT THE WEST 14 CORNER OF SAID SECTION 32;

THENCE, BEARING SOUTH 89'48'39" EAST, ALONG THE NORTH LINE OF THE SOUTHWEST ${m \chi}$ OF SAID SECTION 32, A DISTANCE OF 167.60 FEET TO A POINT;

THENCE, LEAVING SAID NORTH LINE, BEARING SOUTH 45°20'01" WEST, A DISTANCE OF 56.21 FEET TO A POINT;

THENCE, BEARING SOUTH 00°32'54" WEST, A DISTANCE OF 171.42 FEET TO A POINT:

SAID POINT BEING THE BEGINNING OF A CURVE CONCAVE WESTERLY, HAVING A RADIUS OF 3,080.00 FEET, A CENTRAL ANGLE OF 02"15'46", A CHORD LENGTH OF 121.63 FEET BEARING SOUTH 01"40'47" WEST;

THENCE, SOUTHERLY ALONG THE ARC OF SAID CURVE, A DISTANCE OF 121.64 FEET TO A POINT;

THENCE, BEARING NORTH 89'48'51" WEST, A DISTANCE OF 125.60 FEET TO A POINT ON THE WEST LINE OF SAID SECTION 32;

THENCE, BEARING NORTH 00'32'54" EAST, ALONG SAID WEST LINE, A DISTANCE OF 332.66 FEET TO THE POINT OF BEGINNING.

THE ABOVE DESCRIBED PREMISES CONTAIN AN AREA OF 43,268 SQUARE FEET OR 0.99 ACRES, MORE OR LESS. SUBJECT TO ALL EASEMENTS, CONDITIONS AND RESTRICTIONS AS CONTAINED WITHIN THE CHAIN OF TITLE.

PROPOSED ACQUISITION PARCEL ACREAGE = 0.99 ACRES

PORTION OF THE ACQUISITION PARCEL THAT IS ENCUMBERED BY THE FDOT RIGHT-OF-WAY

= 0.19 ACRES

SURVEYORS NOTES

- 1) THIS IS A SKETCH OF LEGAL DESCRIPTION ONLY, NOT A BOUNDARY RETRACEMENT SURVEY.
- 2) THE BEARING BASE FOR THIS SURVEY, IS THE WEST LINE OF SECTION 32. SAID LINE BEARS NORTH 00 32 54 $^{\prime\prime}$ EAST.
- 3) THE SCALE OF THIS DRAWING MAY HAVE BEEN DISTORTED DURING REPRODUCTION PROCESSES.
- 4) THIS LEGAL DESCRIPTION AND SKETCH IS BASED ON THE PRELIMINARY RIGHT OF WAY MAP FOR 66TH AVENUE PREPARED BY BURDETTE AND ASSOCIATES, DATED 10-10-06, AS DIRECTED BY INDIAN RIVER COUNTY, FLORIDA.

SCALE	N/A
DESIGNED BY	DFD
DRAWN BY	DFD
CHECKED BY	ECD

Kimley»Horn
© 2017 XIMLEY-HORN AND ASSOCIATES, INC.

DATE 7/10/17 PROJECT NO. 047035041

LEGAL DESCRIPTION AND SKETCH OF PARCEL 132 INDIAN RIVER COUNTY, FLORIDA SHEET NUMBER

2 OF 2

Domenic.Durr

š

Jul 18, 2017

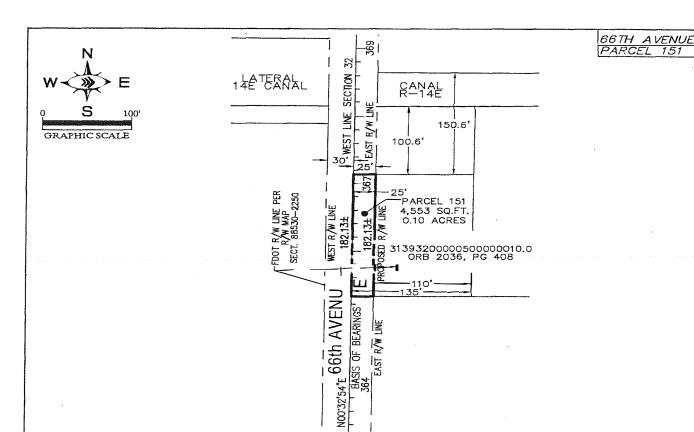
ন্ত

132

132-R.dwg

RC\PARCE.

CO\66TH AVENUE\2017-0112 -- Revised Per



THE WEST 25.00 FEET OF THE FOLLOWING DESCRIBED PARCEL AS RECORDED IN OFFICIAL RECORDS BOOK 2036, PAGE 408 OF THE PUBLIC RECORDS OF INDIAN RIVER COUNTY, FLORIDA.

THE WEST 135 FEET OF THE NORTH ½ OF THE NORTH ½ OF THE SOUTHWEST ¼ OF THE SOUTHWEST ¼ OF SECTION 32, TOWNSHIP 31 SOUTH, RANGE 39 EAST, LESS CANAL RIGHT OF WAY AND LESS THE NORTH 150.6 FEET THEREOF, AS DESCRIBED IN OFFICIAL RECORDS BOOK 254, PAGE 125 OF THE PUBLIC RECORDS OF INDIAN RIVER COUNTY, FLORIDA.

CONTAINING 4,553 SQUARE FEET OR 0.10 ACRES, MORE OR LESS.

SURVEYORS NOTES

- 1) THIS IS A SKETCH OF LEGAL DESCRIPTION ONLY, NOT A BOUNDARY RETRACEMENT SURVEY.
- 2) THE BEARING BASE FOR THIS SURVEY, IS THE WEST LINE OF SECTION 32. SAID LINE BEARS NORTH 00"32"54" EAST.
- 3) THE SCALE OF THIS DRAWING MAY HAVE BEEN DISTORTED DURING REPRODUCTION PROCESSES.
- 4) THIS LEGAL DESCRIPTION AND SKETCH IS BASED ON THE PRELIMINARY RIGHT OF WAY MAP FOR 66TH AVENUE PREPARED BY BURDETTE AND ASSOCIATES, DATED 10-10-06, AS DIRECTED BY INDIAN RIVER COUNTY, FLORIDA.

LEGEND

SECTION LINE EASEMENT LINE PROPERTY LINE PROPOSED RIGHT OF WAY PARCEL RIGHT OF WAY LINE POINT OF COMMENCEMENT POINT OF BEGINNING RIGHT OF WAY P.O.C. P.O.B. R/W ORB OFFICIAL RECORDS BOOK PAGE FLORIDA DEPARTMENT OF TRANSPORTATION FDOT SECT. SECTION

This certifies that a legal description and sketch of the property shown herean was made under my supervision and that this legal description and sketch meets the standards of practice set forth by the Florida Board of Professional Surveyors and Mappers in Chapter 50–17, Florida Administrative Code, pursuant to Section 472.027, Florida Statutes, and that this drawing is a true and accurate representation thereof to the best of my knowledge and beli. Subject to notes and notations shown hereon.

)C- E. E.C. DEMETER, P.S.M. NO. 5179

DATE: JUL 2 4 2017

Not valid without the signature and the original raised seal of a Florida Licensed Surveyor and Mapper.

DESIGNED BY DFD DRAWN BY

Kimley >>> Horn
© 2017 KMEET-ROTH AND ASSICATES, INC.
440 SATH STREET, SUITE 2004 VERD BEACH, PJ. 32000
BMONE. 772—794—4101 FF. 10094 VON
WORKEND FF. 10094 VON
WORKEND FF. 10094 VON

PROJECT NO. 047035041 LEGAL DESCRIPTION AND SKETCH OF PARCEL 151 INDIAN RIVER COUNTY, FLORIDA

SHEET NUMBER 1 OF 1

K:\NRB_Survey\INDIAN RIVER CO\001H AVENUE\2017-0112 - Revised Per IRC\PARCE CHECKED BY ECD

Domenta.Dun

š

졄

₹ <u>55</u>

151~R.chrg

5/30/17

THE WEST 25.00 FEET OF THE FOLLOWING DESCRIBED PARCEL AS RECORDED IN OFFICIAL RECORDS BOOK 2036, PAGE 408 OF THE PUBLIC RECORDS OF INDIAN RIVER COUNTY, FLORIDA.

THE WEST 135 FEET OF THE NORTH 1/2 OF THE NORTH 1/2 OF THE SOUTHWEST 1/4 OF SECTION 32, TOWNSHIP 31 SOUTH, RANGE 39 EAST, LESS CANAL RIGHT OF WAY AND LESS THE NORTH 150.6 FEET THEREOF, AS DESCRIBED IN OFFICIAL RECORDS BOOK 254, PAGE 125 OF THE PUBLIC RECORDS OF INDIAN RIVER COUNTY, FLORIDA.

CONTAINING 4,553 SQUARE FEET OR 0.10 ACRES, MORE OR LESS.

SURVEYORS NOTES

- 1) THIS IS A SKETCH OF LEGAL DESCRIPTION ONLY, NOT A BOUNDARY RETRACEMENT SURVEY.
- 2) THE BEARING BASE FOR THIS SURVEY, IS THE WEST LINE OF SECTION 32. SAID LINE BEARS NORTH 00 $^{\circ}32^{\circ}54^{\circ}$ EAST.
- 3) THE SCALE OF THIS DRAWING MAY HAVE BEEN DISTORTED DURING REPRODUCTION PROCESSES.
- 4) THIS LEGAL DESCRIPTION AND SKETCH IS BASED ON THE PRELIMINARY RIGHT OF WAY MAP FOR 66TH AVENUE PREPARED BY BURDETTE AND ASSOCIATES, DATED 10-10-06, AS DIRECTED BY INDIAN RIVER COUNTY, FLORIDA.

SECTION LINE EASEMENT LINE PROPERTY LINE PROPOSED RIGHT OF WAY PARCEL RIGHT OF WAY LINE POINT OF COMMENCEMENT POINT OF BEGINNING RIGHT OF WAY P.O.C. P.O.B. R/W

ORB OFFICIAL RECORDS BOOK PG PAGE FLORIDA DEPARTMENT OF TRANSPORTATION FDOT

SECT. SECTION

LEGEND

This certifies that a legal description and sketch of the property shown hereon was made under my supervision and that this legal description and sketch meets the standards of practice set forth by the Florida Board of Professional Surveyors and Mappers in Chapter 5J-17, Florida Administrative Code, pursuant to Section 472.027, Florida Statutes, and that this drawing is a true and accurate representation thereof to the best of my knowledge and belief. Subject to notes and notations shown hereon.

E.C. DEMETER, P.S.M. NO. 5179

DATE: JUL 2 4 2017

ノニ

Not valid without the signature and the original raised seal of a Florida Licensed Surveyor and Map, per.

SCALE 1"==100" DRAWN BY DFD

H Xepa

贸

当

ŭ

15(-R.dwg

RC\PARCEL

Revised Per

AVENUE\2017-0112 --

CO\66TH

WHE SURRY/INDIAN RIVER

Kimley »Horn

DATE 5/30/17 PROJECT NO. 047035041

LEGAL DESCRIPTION AND SKETCH OF PARCEL 151

SHEET NUMBER 1 OF 1

INDIAN RIVER COUNTY, FLORIDA